National Park Service U.S. Department of the Interior

NATIONAL PARK SERVICE

Summer 2024 Trip Planner

Park Maps Available on Pages 4-5

Road Conditions: (559) 565-3341, (Press 1, Then 1)

Welcome to the Land of Giants

Rising from 1,300 feet (396 m) to 14,494 feet (4,418 m), the highest elevation in the lower 48 states, Sequoia and Kings Canyon National Parks protect a spectacular elevational range. Dramatic shifts from hot foothills to cool forests to the cold High Sierra can be found here.

The extremely varied conditions in the parks make it home to a wide diversity of plants and animals. The parks encompass steep roads, trails that climb mountains, and cold rivers that plunge down from epic heights. This is not one, but two national parks— Sequoia and Kings Canyon—managed by the National Park Service as one unit. Look for evidence of past fires and storms. The 2021 KNP Complex Fire burned along much of the Generals Highway. Record-breaking precipitation in winter 2022-2023 fell on burned slopes that had been cleared of vegetation. The resulting mudslides caused significant damage to park highways and roads.

Crews continue to work on repairs in 2024. Road construction may cause driving delays through the summer. In addition, some roads will remain closed. Please have patience as the parks work to safely maintain roads and continue recovery from past damage.

Find a Visitor Center

Visitor Center	Park Area	Through Sept 2	Sept 3 – Oct 14
Foothills Visitor Center	Foothills	8 am to 5 pm	8 am to 5 pm
Giant Forest Museum	Giant Forest	9 am to 6 pm	9 am to 5 pm
Lodgepole Visitor Center	Lodgepole	8 am to 5 pm	8 am to 5 pm Closes September 29
Kings Canyon Visitor Center	Grant Grove	8 am to 5 pm	8 am to 5 pm
Cedar Grove Visitor Center	Cedar Grove	9 am to 5 pm	9 am to 5 pm Closes September 23

Getting Around the Parks



www.nps.gov/seki/planyourvisit/conditions.htm Important Information

Free Public Wi-Fi Foothills Visitor Center Kings Canyon Visitor Center

EMERGENCY — DIAL 911

Emergency calls can be made on any cellular network, even if you do not have service for regular calls.

Gasoline and Charging Stations

There is no gas or charging station available in the parks. Gas may be available in Sequoia National Forest. Call ahead of time to check: Hume Lake (559) 305-7770 or Stony Creek Lodge (877) 828-1440.

Road Closures (subject to change)

- Crystal Cave Road
- Redwood Mountain Road
- Middle Fork Road

Vehicle Emergencies and Towing

The parks do not tow or repair vehicles. If you are blocking traffic, call 911 or contact the emergency communications center at (559) 565-3341, ext. 9.

River Safety

Drive Distances and Times

	Foothills	Giant Forest	General	Lodgepole	Grant Grove
	Visitor Center	Museum	Sherman Tree	Village	Village
Foothills		16 mi (25 km)	18 mi (28 km)	20 mi (32 km)	46 mi (74 km)
Visitor Center		60 minutes	70 minutes	80 minutes	120 minutes
Giant Forest	16 mi (25 km)		3.8 mi (6.1 km)	4.5 mi (7.2 km)	30 mi (48 km)
Museum	60 minutes		10 minutes	15 minutes	65 minutes
General	18 mi (28 km)	3.8 mi (6.1 km)		3 mi (4.8 km)	29 mi (47 km)
Sherman Tree	70 minutes	10 minutes		10 minutes	60 minutes
Lodgepole	20 mi (32 km)	4.5 mi (7.2 km)	3 mi (4.8 km)		26 mi (42 km)
Village	80 minutes	15 minutes	10 minutes		45 minutes
Grant Grove	46 mi (74 km)	30 mi (48 km)	29 mi (47 km)	26 mi (42 km)	
Village	120 minutes	65 minutes	60 minutes	45 minutes	

Table of Contents

Visitor Center Hours 1 Drive Times 1 Vehicle Length Restrictions 1 Services and Facilities 2

Campgrounds 2
Experience Wilderness 3
Sequoia National Forest 3
Maps 4–5

Ranger Recommendations4–5Safety and Regulations6Accessibility in the Parks6Información en Español7

Rivers are swift and cold. Rocks are slippery. Do not leave children alone near water.

Vehicle Length Restrictions and Recommendations

Road	Length Limit
Generals Highway: Foothills Visitor Center to Potwisha Campground	24 feet ¹ 7.3 m
Generals Highway: Potwisha	22 feet¹
Campground to Giant Forest	6.7 m
Moro Rock /	22 feet ²
Crescent Meadow Road	6.7 m

¹Recommendation, ²Restriction (longer vehicles not allowed)

Park Areas 8	
Shuttles and Parking	
in Giant Forest 8	
Sequoia Parks Conservancy	8

Information in this newspaper can change at any time.



Sequoia and Kings Canyon National Parks National Park Service U.S. Department of the Inte

Welcome! Ask for printed information in other languages.

¡Bienvenido! Solicite información impresa en español.

Bienvenue! Demandez des informations imprimées en français.

Wilkommen! Fordern Sie gedruckte Informationen in deutscher Sprache an.

Benvenuti! Richiedi informazioni stampate in italiano.

Sequoia and Kings Canyon National Parks (559) 565-3341

Mailing Address Sequoia and Kings Canyon NPs 47050 Generals Highway Three Rivers, CA 93271

E-mail seki_information@nps.gov

Web nps.gov/seki

Free Public Wi-Fi **Foothills Visitor Center** Kings Canyon Visitor Center

F 💿 🕅 @sequoiakingsnps

Emergency - Dial 911

Park Fees

Pay your entrance fee at park entrance stations. Annual and lifetime passes cover this fee. Pass and photo ID are

7-day Passes

required for access.

Single Vehicle. \$35 \$30 Motorcycle. Individual \$20

Sequoia and Kings Canyon Pass

Annual Pass \$70 (access only to Sequoia and Kings Canyon NPs) Annual Pass ..

Interagency Annual and **Lifetime Passes**

Annual Pass \$80
Lifetime Senior Pass
Annual Senior Pass \$20 (for US Residents / Citizens aged 62+)
Annual Military Pass Free (for active-duty military and dependents)
Lifetime Military PassFree (for Gold Star family members or veterans)
Access Pass

Other Passes Honored

Golden Age, Golden Access, Volunteer, and 4th Grade (Every Kid Outdoors)

The Fees You Pay Make a Difference!

The parks use these funds for projects that protect and improve visitor services such as: • Maintaining campgrounds

- Educating students
- Improving accessibility
- Fare-free Sequoia Shuttle

Foothills	Giant Forest
Foothills Visitor CenterPark store (SPC)	Giant Forest MuseumPark store (SPC)
Free public Wi-FiPicnic area nearby	Shuttle stop
? # ≈ #	
	ل تا بخ
	Wuksachi
Lodgepole Village	Wuksachi Lodge
• Park store (SPC)	Lobby open 24 hours • Gift shop: 8 am – 8 pm
Wilderness permits	
	Wuksachi Lodge's Peaks Restaurant & Pizza Kit
 Village Market and Grill Market: 8 am – 9 pm 	 Open to the public Breakfast: 7 am – 10 am
 Lodgepole Grill: 9 am – 7 pm 	 Lunch: 11:30 am – 5 pm Dinner: 5 pm – 10 pm
!	Bar open for lunch & dinr
	ĬIJ ĬIJ
<u> </u>	ional Park
Kings Canyon Nat	Village Shops
Grant Grove Village	• Market: 7 am – 9 pm
Kings Canyon Visitor CenterPark store (SPC)	 Gift shop: 10 am – 7 pm Post office: weekdays,
Free public Wi-FiWilderness permits	9 am - 12 pm and 1 pm - 4
	(# • • •
	John Muir Lodge and Cabins
٣ (Lobby open 24 hours
Grant Grove Restaurant	
 Breakfast: 7 am - 10 am Lunch: 11:30 am - 3 pm 	Grant Grove Stables
 Dinner: 4 pm – 8 pm 	9 am – 4 pm. Closes Septembe Call (559) 335-9292
\	
SPC = Sequoia Parks Conservancy	

Campsites hold up to six people and each site has a picnic table, a fire ring with grill, and a metal food storage box. Check-in and checkout are at noon.

Campsite Fee (Reservation Required) \$32 per night

See map on pages 4-5 for campground locations. Campgrounds are subject to closure due to weather or natural events.

Camping Information

Toilets Open campgrounds have flush toilets.

Quiet Hours (No Generator Use) Quiet hours are 10 pm to 6 am.

Dump Stations Potwisha Campground Lodgepole Campground

Campfires

Campfires must be out cold before you leave your campsite.

Roadside Camping

Roadside camping is not permitted in the parks. Camp only in designated campground sites.

Propane and Fuel Canisters Please recycle fuel canisters at home.

No Shows

Sites that remain vacant by noon on the second day of a reservation may be released for new reservations.

•	conditions.
	To check for lodging availability inside the parks, call (866) 807-3598 or visit www.visitsequoia.com/lodging
	Mineral King
	Mineral King Ranger StationWilderness Permits
	 Silver City Mountain Resort (PRIVATELY OWNED) (559) 242-3510 Monday to Thursday: 8 am - 7 pm Friday to Sunday: 8 am - 8 pm
	(# =
	Listing of Silver City Resort does not constitute or imply an endorsement, recommendation, or favoring by the United States Government.
	Cedar Grove Village
	Cedar Grove Visitor Center
ž	Coder Crove Lodge Market and Crill

Ranger-led

Check visitor centers for schedules.

regularly.

Services are subject

to change based on

programs offered





Cedar Grove Pack Station June 10 to September 2: 9 am – 4 pm. Call (559) 565-3360.

ľγ (

Kings Canyon National Park

Campground Options			
Campground	Area	Status	
Azalea	Grant Grove	OPEN	
Sunset Regular Sites	Grant Grove	OPEN until Sentinel opens	
Sunset Group Sites	Grant Grove	OPEN	
Crystal Springs	Grant Grove	OPEN	
Sentinel	Cedar Grove	OPEN no earlier than July 1	
Seguoia National Park			

Campground Options

Campground	Area	Status
Potwisha	Foothills	OPEN
odgepole	Giant Forest	OPEN
Cold Springs	Mineral King	Opening Date TBD
Atwell Mill	Mineral King	Opening Date TBD

All other campgrounds are closed for repairs in 2024.

Experience Wilderness





During the summer quota period, May 24 to September 28, there are limits on the number of people each day that may enter the wilderness at an entry point and a fee is required. Most trailheads allow advance

Wilder

Area

Foothills

Giant For Lodgepo

Grant Gr

Mineral H

Cedar Gr

Services and Facilities

Sequoia National Forest, Montecito Sequoia Lodge (559) 565-3388 Hume Lake District Office located in Dunlap, CA. When open, this lodge has cabins, Open 8 am - 4:30 pm, a restaurant, a hotel, and Wi-Fi. Monday through Friday (559) 338-2251 or visit their w https://www.fs.usda.gov/recarea/sequoia/

Campgrounds

- Landslide Princess
- Tenmile

Dispersed Camping Dispersed camping is available, but restrictions apply. Contact the Hume Lake Office of Sequoia National Forest for more information. Permits for portable stoves or fires are required and are available online at: Ŕ permit.preventwildfiresca.org





Recreation.gov app

www.recreation.gov/mobile-app





Wilderness is untrammeled, natural, and undeveloped. Sequoia and Kings Canyon National Parks are 97% designated Wilderness. Magnificent glacial canyons, broad lake basins, lush meadows, and sheer granite peaks—hallmarks of the most rugged portion of the High Sierra—form the core of the largest expanse of contiguous wilderness in California, which is visited and valued by people from around the world. With a wilderness permit solitude is just a long hike away.

Wilderness Permits

reservations on Recreation.gov. Unused quota permits are available first-come, first-served for walkups at permit issuing stations. Wilderness Permit Station locations can be found below.

ness Permit Stations for Overnight Travel		
	Permit Station	Open Hours
;	Wilderness Office Follow the path south of the visitor center to the Wilderness Office across the rear parking lot.	8 am to 4 pm
rest/ ole	Lodgepole Visitor Center	7 am to 3:30 pm
ove	Kings Canyon Visitor Center	8 am to 5 pm
King	Mineral King Ranger Station	7:30 am to 4 pm
rove	Road's End Permit Station	7 am to 3:30 pm



containers weigh less than 3 pounds (1.3 kg), hold up to 5 days of food, and fit in a backpack. Rent containers at park visitor centers.

Rental Cost \$5 for three nights \$2 per additional night

Food

animal-

storage

These

Wilderness Safety

Water

Park waterways may contain bacteria, including Giardia. Properly filter or treat water before drinking.

Hypothermia

Hypothermia can occur yearround. Stay warm and eat snacks. Symptoms include shivering, exhaustion, confusion, memory loss, slurred speech, and fumbling hands. If symptoms appear, drink warm sugary drinks, and get into dry clothes, sleeping bags, or shelter.

Hiking at Altitude

Most trails in the parks are above 5,000 feet (1,524 m) in elevation. People unaccustomed to high altitudes may need to acclimate to low oxygen levels, which can cause shortness of breath and dehydration. Plan for a slow ascent and drink plenty of water.

Leave a Detailed Itinerary

Create a detailed itinerary of your backpacking trip. Your itinerary should include your start date, time, name of trailhead, camping locations, and your estimated return date. Leave this itinerary with a trusted responsible person.

Emergency - Dial 911

Sequoia National Forest

Sequoia National Forest and Giant Sequoia National Monument have over 1.1 million acres (4,452 sq. km) of recreational opportunities. The forest offers 52 developed campgrounds, more than 1,147 miles (1,846 km) of trails, over 314,448 acres (1,273 sq. km) of wilderness, 222 miles (357 km) of Wild and Scenic Rivers, 2,617 rivers and streams, world-class whitewater rapids, 158 ponds and lakes, boating, fishing, biking, horseback riding, and more.



Upper Stony Creek • Fir Group Cove Group

Wilderness Camping Contact the Hume Lake Office.





Stony Creek Lodge (559) 565-3909 When open, this area has room rentals, a market, and a gas station.

Hume Lake Village (559) 305-7770 Gas pumps are not always open. Call ahead to check fuel pump status.



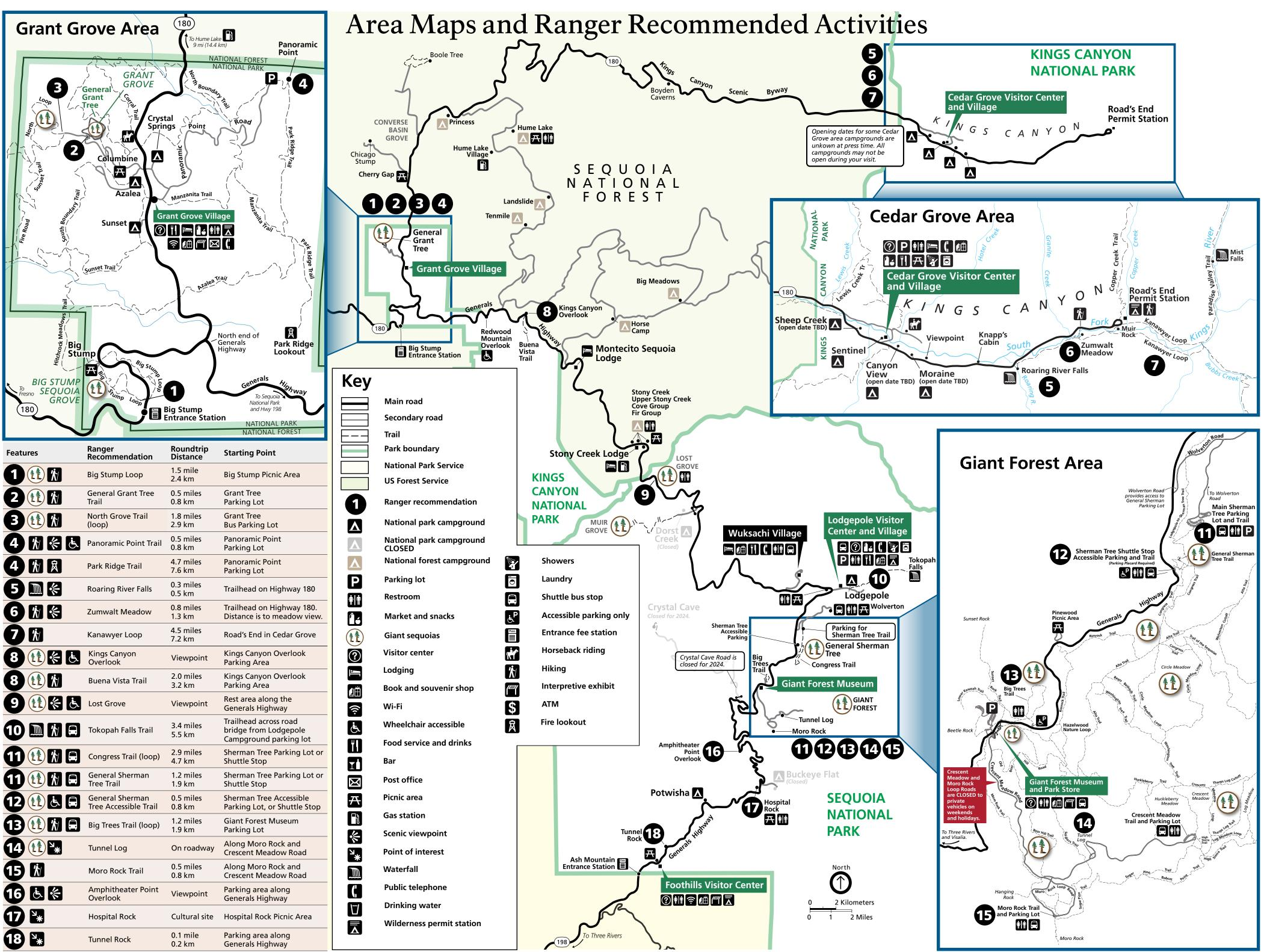
Boyden Cavern Tours of Boyden Cavern are available for a fee. Advance reservations recommended at boydencavern.com







Regulations: National Parks vs National Forests		
	Sequoia and Kings Canyon National Parks	Sequoia National Forest
Pets	Pets are not allowed on trails. Pets on a leash no longer than 6 feet (1.8 m) are allowed in parking lots, picnic areas, and campgrounds.	Pets are allowed in developed areas and on trails. Pets must be on a leash no longer than 6 feet (1.8 m).
Collect Resources	Collecting objects is not allowed in parks. This includes natural objects, such as pine cones, rocks, plants, animals, and cultural artifacts such as arrowheads, beads, or pottery shards.	You may keep a few cones or rocks for personal use. Collecting artifacts such as arrowheads, beads, or pottery shards is prohibited.
Hunting	Not in the parks. You are responsible for understanding and complying with all applicable state, local, and federal firearms laws before entering the parks.	Only seasonally with a license. Call 559-243-4005 or learn more online: wildlife.ca.gov/hunting
Off-Road Driving	Not allowed. Stay on park roads.	Get off-highway-vehicle (OHV) route information at USFS Hume Lake Office in Dunlap.
Cutting Wood	Wood cutting is prohibited, though campers may gather downed wood when not in sequoia groves.	Allowed. Please contact the nearest Forest Service office for guidance and a permit.
Dispersed Car Camping	Not allowed within the parks.	Restrictions apply.



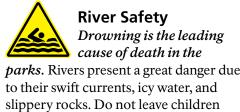
Keep Yourself and the Parks Safe



unattended.

Tree Hazards Branches and trees may fall, whether dead or alive, and when there is no wind

Keep eyes and ears open. Run if you hear cracks or snapping from roots, trunks, or branches. Don't linger under dead, cracked, or broken hanging branches or trees with rotten bases.



You Are in Black Bear Country

Wildlife Viewing

Viewing wildlife is an amazing

responsibility. Give animals room to

move. Stay a minimum distance of

25 yards (23 m) from most wildlife

like bears and mountain lions. In

that wildlife are wild and can be

and 50 yards (46 m) from predators

general, if a wild animal reacts to your

presence, you are too close. Remember

unpredictable when they are disturbed

or surprised. Use binoculars or a zoom

back if an animal approaches you. Keep

25 yards (23 m)

Wildlife Wild and observe from a safe

lens from a safe distance and move

opportunity that comes with

Wildlife Viewing Safety



Keep Wildlife Wild

Pets Pets are not permitted on any trails in the parks. Pets in picnic areas, campgrounds, and on roads must be

People 16 years of age or older are

required to have a California fishing

license. Get copies of park-specific

regulations at any visitor center.

Fishing is permitted in most

areas of the parks, and on

adjacent national forests.

kept on a maximum 6-foot (1.8 m) leash at all times. Pick up and dispose of all pet waste. Do not leave pets unattended or in vehicles.

Even in winter bears can still be active, particularly in the foothills. Bears will grab unattended food and

break into cars when food is visible. Bears have a keen sense of smell and are attracted to human food as

well as anything scented, including hand sanitizer, cosmetics, toiletries, trash, cleaning supplies, and child

safety seats. Bears that have had human food can become bold and persistent in attempts to obtain human

Fire Restrictions <u>کا</u> Fire restrictions may be in place at any time and any elevation. Prohibited

locations for wood or charcoal fires will be posted. Restrictions change as conditions change. Check for information on park bulletin boards or at visitor centers.



It is illegal to discharge a firearm within Sequoia and Kings Canvon National

Parks or to bring one into any federal building. Hunting and trapping are illegal in the parks.



Air Quality In summer months,

ozone concentrations often exceed federal health standards. Ozone can have negative health effects. For air quality information, visit the park website: https://www.nps.gov/seki/learn/ nature/airqualityinfo.htm



Drones Launching, landing, or

operating remotely piloted aircraft (such as model airplanes, quadcopters, or drones) is prohibited.





parques.



Observar la fauna





50 yards (46 m)

PS / ALISON TAGGART-BARONE

Accessibility: Parks for All

Black Bears

Don't let a black bear approach you,

your food, picnic area, or campsite.

your arms, clap your hands, and yell at

persistent. Report to the nearest ranger.

the bear. Keep a safe distance but be

Make yourself appear large: wave

25 yards (23 m) is about two bus-lengths



distance.

Looking for information about accessibility accommodations for people with disabilities? Ask for a free Accessibility Guide at any park visitor center or download it online.

Accessibility Guide

Exploring in the Digital Age

We have an app for that! Download these apps to help plan your visit, find the perfect hike, or reserve a campsite. Need Wi-Fi to download? Find free public Wi-Fi at Foothills and Kings Canyon Visitor Centers.

Assistive Listening Devices At Kings Canyon Visitor Center in Grant Grove, assistive listening

devices and audio descriptions are available for the park film. Assistive listening devices are also available at Lodgepole Visitor Center. Ask at the information desk for a receiver. www.nps.gov/seki/planyourvisit/accessibility.htm

Image: Service National Park Service Image: Service (NPS) App Image: Service Find maps, information, and

an events calendar on this app. Once downloaded, search for Sequoia and Kings Canyon National Parks and download content for offline use.

UniDescription App

This app translates the map of the parks into acoustic media, designed for people who are blind, visually impaired, print dyslexic, or who prefer learning through sound.



Borrow a Wheelchair Borrow a manual wheelchair at Kings Canyon Visitor Center, Giant Forest

Museum, or Lodgepole Visitor Center. Be prepared to provide your address and phone number. Wheelchairs may be used anywhere in the parks but must be returned to where they were borrowed by closing time.



Recreation.gov App This app is your on-the-

go solution for making reservations or purchasing passes. Return to your favorite spot or find a new one by searching for the location that is right for you.

food and may have to be killed. A fed bear is a dead bear. Food storage is the key to protecting humans and

Mountain Lions and Bobcats These animals normally run away when seen. However, if you see one and it does not run away, follow these tips for a safe encounter:

- Do not run; running may trigger a pursuit
- Pick up children.
- not crouch down.
- Hold your ground, or back away slowly, while facing the animal.
- If it acts aggressively, wave your hands, shout, and throw stones and sticks at it.
- If attacked, fight back!
- Report all sightings.



Food Storage

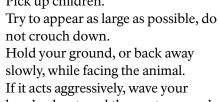
Metal food storage boxes are provided to properly store food and odorous items when not in use. Store all food, coolers, and anything with an odor, including flavored drinks. If a food storage box is unavailable, food items must be stored inside your car trunk or low in the vehicle, out of sight, and with all windows closed. Always keep a clean campsite and deposit all trash in dumpsters. While picnicking, never move away from coolers and tables when food is out. Stay within arm's length of food.

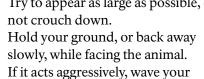




Braille Park Map Borrow a Braille version

of the official park map Braille at park visitor centers. Outdoor exhibits along the Grant Tree Trail have Braille text and tactile features. Kings Canyon Visitor Center and Hospital Rock Picnic Area have tactile interpretive exhibits.





Bienvenido al país de los gigantes

A una altitud de 1,300 pies (396 m) a 14,494 pies (4,418 m), la mayor elevación en los 48 estados contiguos, estos parques protegen una espectacular cordillera elevada. Dentro de nuestros límites se encuentran impresionantes transiciones, desde las cálidas estribaciones hasta los bosques frescos y la fría High Sierra. En esos parques tienen su hogar diversas plantas y animales, que viven en condiciones extremadamente variadas. Los parques abarcan empinados caminos, senderos que trepan por las montañas y ríos que se desploman desde alturas épicas. En sus recorridos, busque evidencias de incendios y tormentas pasadas.

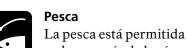
El incendio KNP ardió a lo largo de casi toda el Generals Highway en 2021; después, el invierno de 2022-2023 trajo una precipitación sin precedentes. La lluvia y la nieve que cayeron en las laderas guemadas causaron daños significativos a las carreteras y caminos del parque. Ahora hay cuadrillas trabajando en la reparación pero es probable que la construcción de caminos cause demoras en el tráfico durante todo el verano. Tenga paciencia mientras trabajamos para restablecer el acceso seguro a los parques.

Manténgase usted mismo y el parque a salvo

Restricciones de hacer fuego

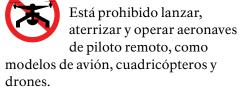
En cualquier momento y en cualquier elevación puede haber restricciones de hacer fuego. Se publicarán los lugares donde está prohibido hacer fogatas de madera o de carbón. Las restricciones cambian conforme cambien las condiciones. Busque la información en los tableros de anuncios del parque o en los centros de visitantes.

Armas de fuego Es ilegal disparar armas de fuego en los parques, así como introducirlas en cualquier edificio federal. Es ilegal cazar y atrapar animales en los



en la mayoría de las áreas de estos parques y en los bosques nacionales adyacentes. A las personas de 16 años o más se les requieren que tengan una licencia de pescar de California. Obtenga los reglamentos específicos del parque en el centro de visitantes.





Calidad del aire En los meses de verano, la concentración de ozono en ocasiones supera las normas

federales de salud. El ozono puede tener efectos negativos en la salud. Para obtener información sobre la calidad del aire, visite el sitio web del parque: https://www.nps.gov/seki/learn/ nature/airqualityinfo.htm



Mascotas No se permiten mascotas en ningún sendero de los parques. Pueden tenerse

mascotas en las áreas designadas, con una correa de máximo 6 pies (1.8 m) en todo momento. Recoja y deseche todos los desechos de su mascota. No deje desatendidas sus mascotas ni adentro de vehículos que puedan sobrecalentarse fácilmente.



Peligros con los árboles Pueden caer ramas y árboles, ya sea muertos o vivos, y cuando no

haya viento. Tenga los ojos abiertos y escuche con atención. Corra si escucha crujidos o chasquidos de raíces, troncos o ramas. No se entretenga debajo de ramas muertas, rajadas o rotas y colgantes, ni de árboles con la base podrida.



Seguridad en ríos El ahogamiento es la causa principal de muerte en los parques. Los ríos

representan un gran peligro debido a las rápidas corrientes y a las rocas resbalosas. No deje desatendidos a los niños.

Almacenamiento de comida

Conserve la fauna silvestre

Está en tierra de osos. Los osos se apoderan de la comida desatendida y entran a la fuerza en los autos donde ven alimento. Los osos tienen un refinado sentido del olfato y se sienten atraídos por la comida de los humanos, así como por el desinfectante de manos, los cosméticos, los artículos de tocador, la basura, los artículos de limpieza y los asientos de seguridad para niños. Los osos que han probado alimento humano pueden volverse agresivos y peligrosos, y tienen que ser sacrificados. Un oso alimentado es un oso muerto. Guardar los alimentos es la clave para proteger a humanos y osos.

Observación de la fauna y seguridad

Observar la fauna es una oportunidad maravillosa que implica responsabilidades. Dé espacio a los animales. La mejor forma de estar a salvo al observar la fauna es darles a los animales espacio para moverse. Manténgase a por lo menos 25 yardas (23 m) de distancia de la mayoría de los animales y a 50 yardas (46 m) de depredadores, como osos y pumas. En general, si un animal salvaje reacciona a su presencia, usted está demasiado cerca. Recuerde que los animales salvajes pueden ser impredecibles cuando se sienten perturbados o

sorprendidos. Use binoculares o una lente de zoom a una distancia prudente y retroceda si el animal se le acerca. Conserve la fauna silvestre y obsérvela desde una distancia prudente.

Los osos negros

Si ve a un oso negro, no permita que se le acerque a usted, a su comida ni a su área de picnic o de campamento. Agite los brazos, haga ruidos fuertes y arroje piedras pequeñas en su dirección. Mantenga una distancia prudente, pero sea persistente.

Los pumas y los gatos monteses normalmente corren cuando son vistos. Sin embargo, si usted ve a un puma o un gato montés y éstos no corren, siga estos consejos para que el encuentro sea seguro:

- No corra; correr podría provocar una persecución.
- Recoja a sus niños.
- Trate de aparecer lo más grande posible; no se acuclille.
- Manténgase firme o retroceda lentamente, dándole la cara al animal.
- Si el animal actúa agresivamente, agite los brazos, grite y arroje piedras o palos en su dirección.
- ¡Si lo ataca, defiéndase!
- Reporte todas las observaciones.

Se le proporcionan cajas metálicas para que guarde adecuadamente los alimentos y artículos que tengan olor cuando no los esté usando. Guarde bien todos los alimentos, las neveras portátiles y cualquier cosa con olor, incluso los asientos de seguridad para niños y las bebidas saborizadas. Si no dispone de una caja para guardar alimentos, debe guardarlos en el maletero de su auto, o en la parte baja del vehículo, fuera de la vista y con las ventanas cerradas. Mantenga siempre limpio el campamento y deseche toda la basura en los contenedores. Cuando esté de picnic, no se aleje de las neveras portátiles ni de las mesas cuando la comida esté afuera. Manténgase a un brazo de distancia de la comida.



25 yardas (23 m)

50 yardas (46 m

la 25 yardas (23 m) son aproximadamente dos longitudes de autobús

Condiciones actuales

Guía de accesibilidad

Encuentre la guía de accesibilidad gratuita en cualquier centro de visitantes del parque o en línea.

Información importante Wi-Fi pública gratuita Foothills Visitor Center Kings Canyon Visitor Center

EMERGENCIAS: LLAME AL 911

Estado de las carreteras (559) 565-3341, (oprima 1, después 1)

Normas viales

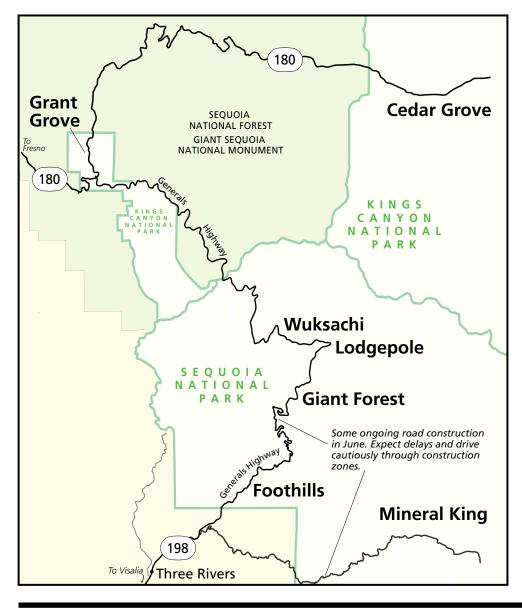
Gasolina

- Dentro de los límites del parque no se dispone de gasolineras. Hay gasolina disponible dentro del Sequoia National Forest:
- Hume Lake
- (559) 305-7770
- Stony Creek Lodge (559) 565-3909

Cierre de carreteras

- Crystal Cave Road
- Redwood Mountain Road
- Middle Fork Road





Park Areas

Cedar Grove is in a glaciated valley featuring towering cliffs, tumbling waterfalls, and the powerful Kings River, whose canyon gave the park its name. Services may be limited in 2024 following recovery from natural disasters in 2023.

Grant Grove is the gateway to Kings Canyon National Park. A few miles from the Kings Canyon entrance, Grant Grove Village offers camping and lodging, with a variety of services nearby. Visit the General Grant Tree and other monarch sequoia, or try a longer trail through montane forests. For a glimpse into alpine wilderness, hike to Panoramic Point.

Wuksachi has a lodge and restaurant that offer additional services. In summer, ride fare-free shuttles throughout the area.

Lodgepole offers camping, supplies, and dining. In summer, ride fare-free shuttles throughout the area.

Giant Forest offers the finest sequoia groves on Earth. Take a day hike or enjoy an overnight backpacking trip. Trails in this area lead to the largest tree on Earth—the General Sherman Tree—and through the Giant Forest sequoia grove. In summer, ride fare-free shuttles throughout the area.

Foothills of Sequoia National Park are ruled by the seasons. Summer brings hot and dry conditions to the area, and most visitors are passing through on their way to cooler elevations. Fall and winter offer mild temperatures that are ideal for hiking. In spring, wildflowers are abundant. This diverse landscape is home to more plants and animal species than any other park landscape.

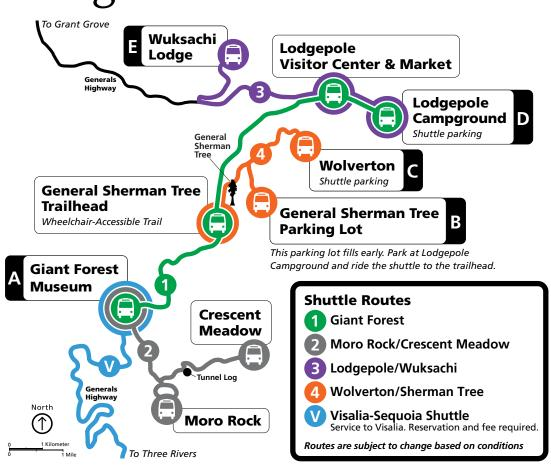
Mineral King is reached via a 25-mile steep, winding road. RVs and trailers are not recommended. It is the highest place you can go in the parks by vehicle. The Mineral King subalpine valley consists of pine, sequoia, and fir forests.

Free Shuttles and Parking in the Giant Forest

Parking may be difficult to find in popular areas of Sequoia National Park during summer. **Through September 2**, fare-free park shuttles stop at each of these locations, between 8:30 am and 6 pm, daily. Please be patient with staff if lines are long.

First Shuttle	Last Shuttle	Intervals
8:30 am	6 pm	Every 10 to
	•	15 minutes

Stop	Name	Parking Information	
Α	Giant Forest Museum	This lot normally fills by 10 am. It is located across the road from the Giant Forest Museum.	
В	General Sherman Tree Parking Lot	This lot usually fills by noon. Located off of Wolverton Road.	
С	Wolverton	This lot is at the end of Wolverton Road and features a picnic area and trailhead.	
D	Lodgepole Campground	Park in the large lot just beyond the campground kiosk.	
E	Wuksachi Lodge	Continue past the lodge for parking. The lodge features a restaurant.	0





purchase makes Sequoia Parks

Conservancy's work possible.

Foothills Visitor Center

Kings Canyon Visitor Center

Visitor Center at Lake Kaweah

Giant Forest Museum

Or shop virtually

store.sequoiaparksconservancy.org

Park Store Locations

•



Sequoia Parks Conservancy (SPC)

is the official nonprofit partner of Sequoia and Kings Canyon National Parks. Their mission is to fund and enable projects and programs that protect, preserve, and provide access to the natural and cultural resources of the parks.



Support SPC!

www.sequoiaparksconservancy.org/support-a-program.html

@SequoiaParksConservancy



This publication and other park projects would not be possible without your donations to Sequoia Parks Conservancy.

Remember your visit with a
purchase from one of the park
stores. Park stores inside visitor
centers offer books and other
keepsakes such as postcards,
magnets, and t-shirts. EveryAdventure awaits with Sequoia
Parks Conservancy. There is so much
to explore within our parks. Join
guides on a nature walk, astronomy
program, or custom adventure. The
only thing missing is you!



www.sequoia parks conservancy.org/current adventures.html



Become a Friend of Sequoia Parks Conservancy. When you become a Friend of Sequoia Parks Conservancy with a donation of \$35 or more, you support our many education, conservation, restoration, and preservation projects. As a Friend, you will stay connected through special programs, events, and offers throughout the year. You will also receive 15% off purchases at retail locations throughout Sequoia and Kings Canyon National Parks, through our online store, and in hundreds of parks and public lands throughout the country.



www.sequoiaparksconservancy.org/become-a-friend.html

