National monument proclamations for sites that are managed by other federal agencies.

1. Admiralty Island

No. 4611

December 1, 1978, 93 Stat. 1446, 16 U.S.C. 431 note 43 F.R. 57009

ADMIRALTY ISLAND NATIONAL MONUMENT

BY THE PRESIDENT OF THE UNITED STATES OF AMERICA A PROCLAMATION

Admiralty Island is outstanding for its superlative combination of scientific and historic objects. Admiralty Island contains unique resources of scientific interest which need protection to assure continued opportunities for study.

Admiralty Island has been continuously inhabited by Tlingit Indians for approximately 10,000 years. Archeological sites and objects are plentiful in the areas of Angoon, Chaik Bay, Whitewater Bay and other bays and inlets on the island. These resources provide historical documentation of continuing values for study. The continued presence of these natives on the island add to the scientific and historical value of the area.

The cultural history of the Tlingit Indians is rich in ceremony and creative arts and complex in its social, legal and political systems. Admiralty provides a unique combination of archeological and historical resources in a relatively unspoiled natural ecosystem that enhances their value for scientific study.

Subsequent to exploration and mapping by Captain George Vancouver at the end of the 18th century, Russian fur traders, Yankee whalers, and miners and prospectors have left objects and sites on Admiralty which provide valuable historical documentation of white settlement and exploitation of the island and its resources. Admiralty Island is rich in historic structures and sites, including whaling station, canneries, old mining structures and old village sites, for example Killisnoo Village where a whaling and herring saltery station were established in 1880.

Unusual aspects of the island ecology include its exceptional distribution of animal species, including dense populations of brown bears and eagles but excluding entirely - because of the island's separation from the mainland - a large number of species indigenous to the general area. This peculiar distribution enhances the island's value for scientific study.

The unique island ecology includes the highest density of nesting bald eagles (more than are found in all the other States combined); large numbers of Alaska brown bear; and the largest unspoiled coastal island ecosystem in North America. Admiralty Island was added to the Tongass National Forest in 1909, and specific portions of the island have been designated as bear and eagle management areas and numerous scientific studies of the bear and eagle habitat have been conducted by scientists from around the world. The island is an outdoor living laboratory for the study of bald eagle and Alaska brown bear.

Protection of the entire island, exclusive of the Mansfield Peninsula, is necessary to preserve intact the unique scientific and historic objects and sites located there. Designation of a smaller area would not serve the scientific purpose of preserving intact this unique coastal island ecosystem.

Hunting and fishing shall continue to be regulated, permitted and controlled in accord with the statutory authorities applicable to the Monument area.

Section 2 of the Act of June 8, 1906 (34 Stat. 225, 16 U.S.C. 431), authorizes the President, in his discretion, to declare by public proclamation historic landmarks, historic and prehistoric structures, and other objects of historic or scientific interest that are situated upon the lands owned or controlled by the government of the United States to be National Monuments, and to reserve as part thereof parcels of land, the limits of which in all cases shall be confined to the smallest area compatible with the proper care and management of the objects protected.

NOW, THEREFORE, I, JIMMY CARTER, President of the United States of America, by the authority vested in me by section 2 of the Act of June 8, 1906, (34 Stat. 225, 16 U.S.C. 431), do proclaim that there are hereby set apart and reserved as the Admiralty Island National Monument all lands, including submerged lands, and waters owned or controlled by the United States within the boundaries of the area described on the document entitled "Admiralty Island National Monument (Copper River Meridian)", attached to and forming a part of this Proclamation. The area reserved consists of approximately 1,100,000 acres, and is the smallest area compatible with the proper care and management of the objects to be protected. Lands, including submerged lands, and waters within these boundaries not owned by the United States shall be reserved as a part of the Monument upon acquisition of title thereto by the United States.

All lands, including submerged lands, and all waters within the boundaries of this Monument, are hereby appropriated and withdrawn from entry, location, selection, sale or other disposition under the public land laws, other than exchange. There is also reserved all water necessary to the proper care and management of the those objects protected by this Monument and for the proper administration of the Monument in accordance with applicable laws.

The establishment of this Monument is subject to valid existing rights, including, but not limited to, valid selections under the Alaska Native Claims Settlement Act, as amended (43 U.S.C. 1601 et seq.), and under or confirmed in the Alaska Statehood Act (48 U.S.C. Note preceding Section 21).

Nothing in this Proclamation shall be deemed to revoke any existing withdrawal, reservation or appropriation, including any withdrawal under section 17(d)(1) of the Alaska Native Claims Settlement Act (43 U.S.C. 1616(d)(1)); however, the National Monument shall be the dominant reservation. Nothing in this Proclamation is intended to modify or revoke the terms of the Memorandum of Understanding dated September 1, 1972, entered into between the State of Alaska and the United States as part of the negotiated settlement of Alaska v. Morton, Civil No. A-48-72 (D. Alaska, Complaint filed April 10, 1972).

Warning is hereby given to all unauthorized persons not to appropriate, injure, destroy or remove any feature of this Monument and not to locate or settle upon any of the lands thereof.

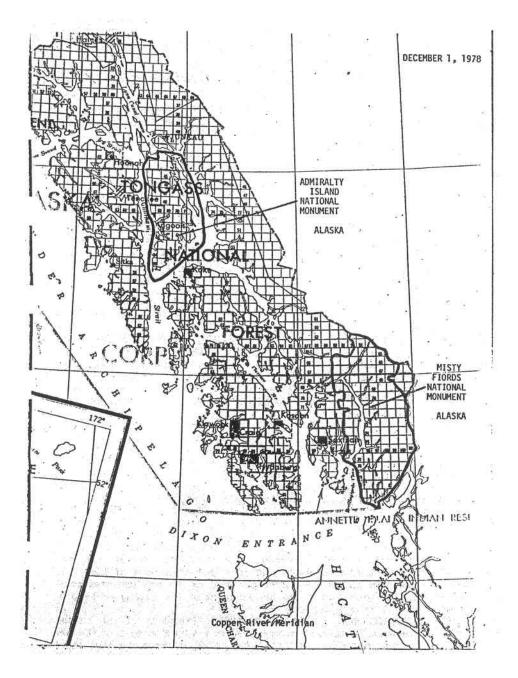
IN WITNESS WHEREOF, I have hereunto set my hand this first day of December, in the year of our Lord nineteen hundred and seventy-eight, and of the Independence of the United States of America the two hundred and third.

JIMMY CARTER

ADMIRALTY ISLAND NATIONAL MONUMENT

COPPER RIVER MERIDIAN

- T. 42 S., R. 66 E., all land on the south side of Stevens Passage including small island adjacent to Admiralty Cove.
- T. 42 S., R. 67 E., all land on the south side of Stevens passage.
- T. 43 S., R. 65 E., all land south of the hydrographic divide between Fowler Creek and Greens Creek excluding land on the Mansfield Peninsula.
- T. 43 S., R. 66 E., all lands south of hydrographic divide between Young Bay and Greens Creek.
- T. 43 S., R. 67 E., all lands except those draining into Admiralty Creek.
- T. 43 S., Rs. 68 E.,
- T. 43 S., R. 69 E., all lands on the west side of Stevens passage including Grand Island.
- T. 44 S., Rs. 65 through 68 e.,
- T. 44 S., R. 69 E., all land on the west side of Stevens passage including Grand Island.
- T. 45 S., Rs. 66 though 70 E.,
- T. 46 S., Rs. 66 though 71 E.,
- T. 47 S., Rs. 66 though 71 E.,
- T. 48 S., Rs. 66 though 71 E.,
- T. 49 S., Rs. 66 though 72 E.,
- T. 50 S., Rs. 66 though 72 E.,
- T. 51 S., Rs. 66 though 72 E.,
- T. 52 S., Rs. 66 though 72 E.,
- T. 53 S., Rs. 66 though 73 E.,
- T. 54 S., Rs. 66 though 71 E.,
- T. 55 S., Rs. 66 though 70 E.,
- T. 56 S., Rs. 68 an 69 E., including Yasha Island.



2. Agua Fria

No. 7263 January 11, 2000, 114 Stat. 3231, 16 U.S.C. 431 note 65 F.R. 2817

ESTABLISHMENT OF THE AGUA FRIA NATIONAL MONUMENT

BY THE PRESIDENT OF THE UNITED STATES OF AMERICA A PROCLAMATION

The windswept, grassy mesas and formidable canyons of Agua Fria National Monument embrace an extraordinary array of scientific and historic resources. The ancient ruins within the monument, with their breathtaking vistas and spectacular petroglyphs, provide a link to the past, offering insights into the lives of the peoples who once inhabited this part of the desert Southwest. The area's architectural features and artifacts are tangible objects that can help researchers reconstruct the human past. Such objects and, more importantly, the spatial relationships among them, provide outstanding opportunities for archeologists to study the way humans interacted with one another, neighboring groups, and with the environment that sustained them in prehistoric times.

The monument contains one of the most significant systems of late prehistoric sites in the American Southwest. Between A.D. 1250 and 1450, its pueblo communities were populated by up to several thousand people. During this time, many dwelling locations in the Southwest were abandoned and groups became aggregated in a relatively small number of densely populated areas. The monument encompasses one of the best examples of these areas, containing important archeological evidence that is crucial to understanding the cultural, social, and economic processes that accompanied this period of significant change.

At least 450 prehistoric sites are known to exist within the monument and there are likely many more. There are at least four major settlements within the area, including Pueblo La Plata, Pueblo Pato, the Baby Canyon Ruin group, and the Lousy Canyon group. These consist of clusters of stone-masonry pueblos, some containing at least 100 rooms. These settlements are typically situated at the edges of steep canyons, and offer a panorama of ruins, distinctive rock art panels, and visually spectacular settings.

Many intact petroglyph sites within the monument contain rock art symbols pecked into the surfaces of boulders and cliff faces. The sites range from single designs on boulders to cliffs covered with hundreds of geometric and abstract symbols. Some of the most impressive sites are associated with major pueblos, such as Pueblo Pato.

The monument holds an extraordinary record of prehistoric agricultural features, including extensive terraces bounded by lines of rocks and other types of landscape modifications. The agricultural areas, as well as other sites, reflect the skills of ancient residents at producing and obtaining food supplies sufficient to sustain a population of several thousand people.

The monument also contains historic sites representing early Anglo-American history through the 19th century, including remnants of Basque sheep camps, historic mining features, and military activities.

In addition to its rich record of human history, the monument contains other objects of scientific interest. This expansive mosaic of semi-desert grassland, cut by ribbons of valuable riparian forest, is an outstanding biological resource. The diversity of vegetative

communities, topographical features, and relative availability of water provide habitat for a wide array of sensitive wildlife species, including the lowland leopard frog, the Mexican garter snake, the common black hawk, and the desert tortoise. Other wildlife is abundant and diverse, including pronghorn, mule deer, and white-tail deer. Javelina, mountain lions, small mammals, reptiles, amphibians, fish, and neotropical migratory birds also inhabit the area. Elk and black bear are present, but less abundant. Four species of native fish, including the longfin dace, the Gila mountain sucker, the Gila chub, and the speckled dace, exist in the Agua Fria River and its tributaries.

Section 2 of the Act of June 8, 1906 (34 Stat. 225, 16 U.S.C. 431) authorizes the President, in his discretion, to declare by public proclamation historic landmarks, historic and prehistoric structures, and other objects of historic or scientific interest that are situated upon the lands owned or controlled by the Government of the United States to be national monuments, and to reserve as a part thereof parcels of land, the limits of which in all cases shall be confined to the smallest area compatible with the proper care and management of the objects to be protected.

WHEREAS it appears that it would be in the public interest to reserve such lands as a national monument to be known as the Agua Fria National Monument:

NOW, THEREFORE, I, WILLIAM J. CLINTON, President of the United States of America, by the authority vested in me by section 2 of the Act of June 8, 1906 (34 Stat. 225, 6 U.S.C. 431), do proclaim that there are hereby set apart and reserved as the Agua Fria National Monument, for the purpose of protecting the objects identified above, all lands and interests in lands owned or controlled by the United States within the boundaries of the area described on the map entitled "Agua Fria National Monument" attached to and forming a part of this proclamation. The federal land and interests in land reserved consist of approximately 71,100 acres, which is the smallest area compatible with the proper care and management of the objects to be protected.

For the purpose of protecting the objects identified above, all motorized and mechanized vehicle use off road will be prohibited, except for emergency or authorized administrative purposes.

Nothing in this proclamation shall be deemed to enlarge or diminish the jurisdiction of the State of Arizona with respect to fish and wildlife management.

The establishment of this monument is subject to valid existing rights.

All Federal lands and interests in lands within the boundaries of this monument are hereby appropriated and withdrawn from all forms of entry, location, selection, sale, leasing, or other disposition under the public land laws, including but not limited to withdrawal from location, entry, and patent under the mining laws, and from disposition under all laws relating to mineral and geothermal leasing, other than by exchange that furthers the protective purposes of the monument. Lands and interests in lands within the proposed monument not owned by the United States shall be reserved as a part of the monument upon acquisition of title thereto by the United States.

There is hereby reserved, as of the date of this proclamation and subject to valid existing rights, a quantity of water sufficient to fulfill the purposes for which this monument is established. Nothing in this reservation shall be construed as a relinquishment or reduction of any water use or rights reserved or appropriated by the United States on or before the date of this proclamation.

The Secretary of the Interior shall manage the monument through the Bureau of Land Management, pursuant to applicable legal authorities, to implement the purposes of this proclamation.

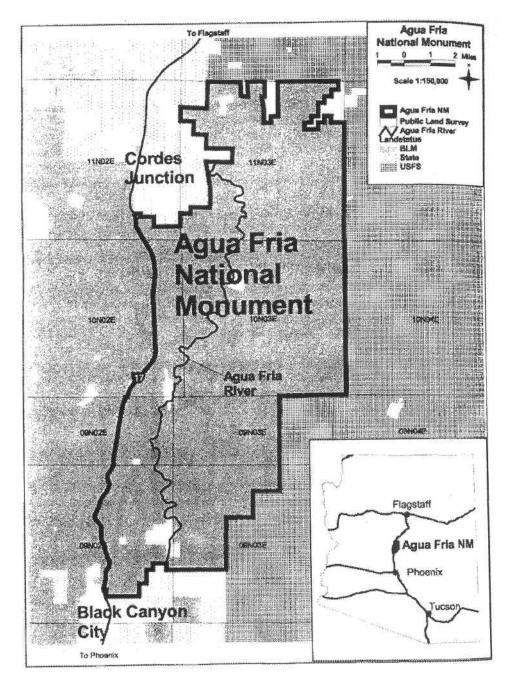
Laws, regulations, and policies followed by the Bureau of Land Management in issuing and administering grazing leases on all lands under its jurisdiction shall continue to apply with regard to the lands in the monument.

Nothing in this proclamation shall be deemed to revoke any existing withdrawal, reservation, or appropriation; however, the national monument shall be the dominant reservation.

Warning is hereby given to all unauthorized persons not to appropriate, injure, destroy, or remove any feature of this monument and not to locate or settle upon any of the lands thereof.

IN WITNESS WHEREOF, I have hereunto set my hand this eleventh day of January, in the year of our Lord two thousand, and of the Independence of the United States of America the two hundred and twenty-fourth.

WILLIAM J. CLINTON



3. Becharof

No. 4613 December 1, 1978, 93 Stat. 1450, 16 U.S.C. 431 43 F.R. 57019

BECHAROF NATIONAL MONUMENT

BY THE PRESIDENT OF THE UNITED STATES OF AMERICA A PROCLAMATION

This monument on the Alaska Peninsula supports one of the densest known populations of the great Alaska brown bear. This area encompasses habitat used by a discrete population of bears for denning and foraging, both north and south of Becharof Lake.

At the southern end of Becharof Lake, several hundred bears concentrate during salmon spawning season. Certain of the bears make their dens in the area on islands a few feet above the water level, a unique phenomenon of great interest in the study of this great carnivore. Deeply worn bear trails also indicate decades of extensive use, making this area important to the study of the bears' long term habits and population fluctuation. Rich salmon spawning habitats and the presence of such prey species as caribou and moose are key factors in the intensive use of the area by the bears.

The biology of the brown bears, their habitat and associated plant and animal species within the monument, together with other ecological features of the area, combine to offer excellent opportunities for scientific study and research.

The area is interesting and significant geologically, as it contains one of Alaska's most recent volcanically active areas, the Gas Rocks under Mount Peulik. Studies here of recent volcanism may contribute to the growing understanding of this powerful geological force.

The land withdrawn and reserved by this Proclamation for the protection of the geological, biological and other phenomena enumerated above supports now, as it has in the past, the unique subsistence culture of the local residents. The continued existence of this culture, which depends on subsistence hunting, and its availability for study, enhance the historic and scientific values of the natural objects protected herein because of the ongoing interaction of the subsistence culture with those objects. Accordingly, the opportunity for local residents to engage in subsistence hunting is a value to be protected and will continue under the administration of the monument.

Section 2 of the Act of June 8, 1906 (34 Stat. 225, 16 U.S.C. 431), authorizes the President, in his discretion, to declare by public proclamation historic landmarks, historic and prehistoric structures, and other objects of historic or scientific interest that are situated upon the lands owned or controlled by the Government of the United States to be national monuments, and to reserve as part thereof parcels of land, the limits of which in all cases shall be confined to the smallest area compatible with the proper care and management of the objects to be protected.

NOW, THEREFORE, I, JIMMY CARTER, President of the United States of America, by the authority vested in me by Section 2 of the Act of June 8, 1906, (34 Stat. 225, 16 U.S.C. 431), do proclaim that there are hereby set apart and reserved as the Becharof National Monument all lands, including submerged lands, and waters owned or controlled by the United States within the boundaries of the area depicted as Becharof National Monument on the map numbered FWS-81-00-0414 attached to and forming a

part of this Proclamation. The area reserved consists of approximately 1,200,000 acres, and is the smallest area compatible with the proper care and management of the objects to be protected. Lands, including submerged lands, and waters within these boundaries not owned by the United States shall be reserved as a part of the monument upon acquisition of title thereto by the United States.

All lands, including submerged lands, and all waters within the boundaries of this monument, are hereby appropriated and withdrawn from entry, location, selection, sale or other disposition under the public land laws, other than exchange. There is also reserved all water necessary to the proper care and management of those objects protected by this monument and for the proper administration of the monument in accordance with applicable laws.

The establishment of this monument is subject to valid existing rights, including, but not limited to, valid selections under the Alaska Native Claims Settlement Act, as amended (43 U.S.C. 1601 et seq.), and under or confirmed in the Alaska Statehood Act (48 U.S.C. Note preceding Section 21).

Nothing in this Proclamation shall be deemed to revoke any existing withdrawal, reservation or appropriation, including any withdrawal under section 17(d)(1) of the Alaska Native Claims Settlement Act, 43 U.S.C. 1616(d)(1); however, the national monument shall be the dominant reservation. Nothing in this Proclamation is intended to modify or revoke the terms of the Memorandum of Understanding dated September 1, 1972, entered into between the State of Alaska and the United States as part of the negotiated settlement of Alaska v. Morton, Civil No. A-48-72 (D. Alaska, Complaint filed April 10, 1972).

The Secretary of the Interior shall promulgate such regulations as are appropriate, including regulation of sport hunting, and of the opportunity to engage in a subsistence lifestyle by local residents. The Secretary may close this national monument, or any portion thereof, to subsistence uses of a particular fish, wildlife or plant population or to sport hunting of a particular fish or wildlife population if necessary for reasons of public safety, administration, or to ensure the natural stability or continued viability of such population.

Warning is hereby given to all unauthorized persons not to appropriate, injure, destroy or remove any feature of this monument and not to locate or settle upon any of the lands thereof.

IN WITNESS WHEREOF, I have hereunto set my hand this 1st day of December, in the year of our Lord nineteen hundred and seventy-eight, and of the Independence of the United States of America the two hundred and third.

JIMMY CARTER

Note: The maps which formed a part of this proclamation are not reproduced here since the reduction necessary from the original would render them unreadable.

4. California Coastal

No. 7264 January 11, 2000, 114 Stat. 3233, 16 U.S.C. 431 note 65 F.R. 2821

ESTABLISHMENT OF THE CALIFORNIA COASTAL NATIONAL MONUMENT

BY THE PRESIDENT OF THE UNITED STATES OF AMERICA A PROCLAMATION

The islands, rocks, and pinnacles of the California Coastal National Monument overwhelm the viewer, as white-capped waves crash into the vertical cliffs or deeply crevassed surge channels and frothy water empties back into the ocean. Amidst that beauty lies irreplaceable scientific values vital to protecting the fragile ecosystems of the California coastline. At land's end, the islands, rocks, exposed reefs, and pinnacles off the coast above mean high tide provide havens for significant populations of sea mammals and birds. They are part of a narrow and important flight lane in the Pacific Flyway, providing essential habitat for feeding, perching, nesting, and shelter.

The California Coastal National Monument is a biological treasure. The thousands of islands, rocks, exposed reefs, and pinnacles are part of the nearshore ocean zone that begins just off shore and ends at the boundary between the continental shelf and continental slope. Waters of this zone are rich in nutrients from upwelling currents and freshwater inflows, supporting a rich array of habitats and organisms. Productive oceanographic factors, such as major ocean currents, stimulate critical biological productivity and diversity in both nearshore and offshore ocean waters.

The monument contains many geologic formations that provide unique habitat for biota. Wave action exerts a strong influence on habitat distribution within the monument. Beaches occur where wave action is light, boulder fields occur in areas of greater wave activity, and rocky outcroppings occur where wave action is greatest. The pounding surf within boulder fields and rocky shores often creates small, but important, habitats known as tidepools, which support creatures uniquely adapted for survival under such extreme physical conditions. Although shoreline habitats may appear distinct from those off shore, they are dependent upon each other, with vital and dynamic exchange of nutrients and organisms being essential to maintaining their healthy ecosystems. As part of California's nearshore ocean zone, the monument is rich in biodiversity and holds many species of scientific interest that can be particularly sensitive to disturbance.

The monument's vegetative character varies greatly. Larger rocks and islands contain diverse growth. Dudleya, Atriplex-Baeria-Rumex, mixed grass-herb, Polypodium, Distichlis, ice plant, Synthyris-Poppy, Eymus, Poa-Baeria, chaparral, and wetlands vegetation are all present. Larger rocks and islands contain a diverse blend of the vegetation types.

The monument provides feeding and nesting habitat for an estimated 200,000 breeding seabirds. Development on the mainland has forced seabirds that once fed and nested in the shoreline ecosystem to retreat to the areas protected by the monument. Pelagic seabird species inhabit salt or brackish water environments for at least part of their annual cycle and breed on offshore islands and rocks. Gulls, the endangered California least tern, the threatened brown pelican, and the snowy plover, among

countless others, all feed on the vegetation and establish their nests in the monument. Both bald eagles and peregrine falcons are found within the monument.

The monument also provides forage and breeding habitat for several mammal species. Pinnipeds are abundant, including the threatened southern sea otter and the Guadalupe fur seal. The monument contains important shelter for male California sea lions in the winter and breeding rookeries for threatened northern (Steller) sea lions in the spring.

Section 2 of the Act of June 8, 1906 (34 Stat. 225, 16 U.S.C. 431) authorizes the President, in his discretion, to declare by public proclamation historic landmarks, historic and prehistoric structures, and other objects of historic or scientific interest that are situated upon the lands owned or controlled by the Government of the United States to be national monuments, and to reserve as a part thereof parcels of land, the limits of which in all cases shall be confined to the smallest area compatible with the proper care and management of the objects to be protected.

WHEREAS it appears that it would be in the public interest to reserve such lands as a national monument to be known as the California Coastal National Monument:

NOW, THEREFORE, I, WILLIAM J. CLINTON, President of the United States of America, by the authority vested in me by section 2 of the Act of June 8, 1906 (34 Stat. 225, 16 U.S.C. 431), do proclaim that there are hereby set apart and reserved as the California Coastal National Monument, for the purpose of protecting the objects identified above, all unappropriated or unreserved lands and interests in lands owned or controlled by the United States in the form of islands, rocks, exposed reefs, and pinnacles above mean high tide within 12 nautical miles of the shoreline of the State of California. The Federal land and interests in land reserved are encompassed in the entire 840 mile Pacific coastline, which is the smallest area compatible with the proper care and management of the objects to be protected.

The establishment of this monument is subject to valid existing rights.

All Federal lands and interests in lands within the boundaries of this monument are hereby appropriated and withdrawn from all forms of entry, location, selection, sale, leasing, or other disposition under the public land laws, including but not limited to withdrawal from location, entry, and patent under the mining laws, and from disposition under all laws relating to mineral and geothermal leasing, other than by exchange that furthers the protective purposes of the monument. Lands and interests in lands within the proposed monument not owned by the United States shall be reserved as a part of the monument upon acquisition of title thereto by the United States.

The Secretary of the Interior shall manage the monument through the Bureau of Land Management, pursuant to applicable legal authorities, to implement the purposes of this proclamation. Nothing in this proclamation shall be deemed to revoke any existing withdrawal, reservation, or appropriation; however, the national monument shall be the dominant reservation.

Nothing in this proclamation shall enlarge or diminish the jurisdiction or authority of the State of California or the United States over submerged or other lands within the territorial waters off the coast of California. Nothing in this proclamation shall affect the rights or obligations of any State or Federal oil or gas lessee within the territorial waters off the California coast.

Warning is hereby given to all unauthorized persons not to appropriate, injure, destroy, or remove any feature of this monument and not to locate or settle upon any of the lands thereof.

IN WITNESS WHEREOF, I have hereunto set my hand this eleventh day of January, in the year of our Lord two thousand, and of the Independence of the United States of America the two hundred and twenty-fourth.

WILLIAM J. CLINTON

5. Canyons of the Ancients

No. 7317 June 9, 2000, 114 Stat. 3319, 16 U.S.C. 431 note 65 F.R. 37243

ESTABLISHMENT OF THE CANYONS OF THE ANCIENTS NATIONAL MONUMENT

BY THE PRESIDENT OF THE UNITED STATES OF AMERICA A PROCLAMATION

Containing the highest known density of archaeological sites in the Nation, the Canyons of the Ancients National Monument holds evidence of cultures and traditions spanning thousands of years. This area, with its intertwined natural and cultural resources, is a rugged landscape, a quality that greatly contributes to the protection of its scientific and historic objects. The monument offers an unparalleled opportunity to observe, study, and experience how cultures lived and adapted over time in the American Southwest.

The complex landscape and remarkable cultural resources of the Canyons of the Ancients National Monument have been a focal point for archaeological interest for over 125 years. Archaeological and historic objects such as cliff dwellings, villages, great kivas, shrines, sacred springs, agricultural fields, check dams, reservoirs, rock art sites, and sweat lodges are spread across the landscape. More than five thousand of these archaeologically important sites have been recorded, and thousands more await documentation and study. The Mockingbird Mesa area has over forty sites per square mile, and several canyons in that area hold more than three hundred sites per square mile.

People have lived and labored to survive among these canyons and mesas for thousands of years, from the earliest known hunters crossing the area 10,000 years ago or more, through Ancestral Puebloan farmers, to the Ute, Navajo, and European settlers whose descendants still call this area home. There is scattered evidence that Paleo-Indians used the region on a sporadic basis for hunting and gathering until around 7500 B.C. During the Archaic period, generally covering the next six thousand years, occupation of the Four Corners area was dominated by hunters and gatherers.

By about 1500 B.C., the more sedentary Basketmakers spread over the landscape. As Ancestral Northern Puebloan people occupied the area around 750 A.D., farming began to blossom, and continued through about 1300 A.D., as the area became part of a much larger prehistoric cultural region that included Mesa Verde to the southeast. Year-round villages were established, originally consisting of pit house dwellings, and later evolving to well-recognized cliff-dwellings. Many archaeologists now believe that throughout this time span, the Ancestral Northern Puebloan people periodically aggregated into larger communities and dispersed into smaller community units. Specifically, during Pueblo I (about 700-900 A.D.) the occupation and site density in the monument area increased. Dwellings tended to be small, with three or four rooms. Then, during Pueblo II (about 900-1150 A.D.), settlements were diminished and highly dispersed. Late in Pueblo II and in early Pueblo III, around 1150 A.D., the size and number of settlements again increased and residential clustering began. Later pueblos were larger multi-storied masonry dwellings with forty to fifty rooms. For the remainder of Pueblo III (1150-1300 A.D.), major aggregation occurred in the monument, typically at large sites at the heads of

canyons. One of these sites includes remains of about 420 rooms, 90 kivas, a great kiva, and a plaza, covering more than ten acres in all.

These villages were wrapped around the upper reaches of canyons and spread down onto talus slopes, enclosed year-round springs and reservoirs, and included low, defensive walls. The changes in architecture and site planning reflected a shift from independent households to a more communal lifestyle.

Farming during the Puebloan period was affected by population growth and changing climate and precipitation patterns. As the population grew, the Ancestral Puebloans expanded into increasingly marginal areas. Natural resources were compromised and poor soil and growing conditions made survival increasingly difficult. When dry conditions persisted, Pueblo communities moved to the south, southwest, and southeast, where descendants of these Ancestral Puebloan peoples live today.

Soon after the Ancestral Puebloans left the monument area, the nomadic Ute and Navajo took advantage of the natural diversity found in the variable topography by moving to lower areas, including the monument's mesas and canyons, during the cooler seasons. A small number of forked stick hogans, brush shelters, and wickiups are the most obvious remnants of this period of occupation.

The natural resources and spectacular land forms of the monument help explain why past and present cultures have chosen to live in the area. The geology of the monument evokes the very essence of the American Southwest. Structurally part of the Paradox Basin, from a distance the landscape looks deceptively benign. From the McElmo Dome in the southern part of the monument, the land slopes gently to the north, giving no indication of its true character. Once inside the area, however, the geology becomes more rugged and dissected. Rising sharply to the north of McElmo Creek, the McElmo Dome itself is buttressed by sheer sandstone cliffs, with mesa tops rimmed by caprock, and deeply incised canyons.

The monument is home to a wide variety of wildlife species, including unique herpetological resources. Crucial habitat for the Mesa Verde nightsnake, long-nosed leopard lizard, and twin-spotted spiny lizard can be found within the monument in the area north of Yellow Jacket Canyon. Peregrine falcons have been observed in the area, as have golden eagles, American kestrels, red-tailed hawks, and northern harriers. Game birds like Gambel's quail and mourning dove are found throughout the monument both in dry, upland habitats, and in lush riparian habitat along the canyon bottoms.

Section 2 of the Act of June 8, 1906 (34 Stat. 225, 16 U.S.C. 431), authorizes the President, in his discretion, to declare by public proclamation historic landmarks, historic and prehistoric structures, and other objects of historic or scientific interest that are situated upon the lands owned or controlled by the Government of the United States to be national monuments, and to reserve as a part thereof parcels of land, the limits of which in all cases shall be confined to the smallest area compatible with the proper care and management of the objects to be protected.

WHEREAS it appears that it would be in the public interest to reserve such lands as a national monument to be known as the Canyons of the Ancients National Monument:

NOW, THEREFORE, I, WILLIAM J. CLINTON, President of the United States of America, by the authority vested in me by section 2 of the Act of June 8, 1906 (34 Stat. 225, 16 U.S.C. 431), do proclaim that there are hereby set apart and reserved as the Canyons of the Ancients National Monument, for the purpose of protecting the objects identified above, all lands and interests in lands owned or controlled by the United States within the boundaries of the area described on the map entitled "Canyons of the Ancients National Monument" attached to and forming a part of this proclamation. The Federal land and interests in land reserved consist of approximately 164,000 acres, which is the smallest area compatible with the proper care and management of the objects to be protected.

All Federal lands and interests in lands within the boundaries of this monument are hereby appropriated and withdrawn from all forms of entry, location, selection, sale, or other disposition under the public land laws, including but not limited to withdrawal from location, entry, and patent under the mining laws, and from disposition under all laws relating to mineral leasing, other than by exchange that furthers the protective purposes of the monument, and except for oil and gas leasing as prescribed herein.

For the purpose of protecting the objects identified above, the Secretary of the Interior shall prohibit all motorized and mechanized vehicle use off road, except for emergency or authorized administrative purposes.

Lands and interests in lands within the proposed monument not owned by the United States shall be reserved as a part of the monument upon acquisition of title thereto by the United States.

Because most of the Federal lands have already been leased for oil and gas, which includes carbon dioxide, and development is already occurring, the monument shall remain open to oil and gas leasing and development; provided, the Secretary of the Interior shall manage the development, subject to valid existing rights, so as not to create any new impacts that interfere with the proper care and management of the objects protected by this proclamation; and provided further, the Secretary may issue new leases only for the purpose of promoting conservation of oil and gas resources in any common reservoir now being produced under existing leases, or to protect against drainage.

The Secretary of the Interior shall prepare a transportation plan that addresses the actions, including road closures or travel restrictions, necessary to protect the objects identified in this proclamation.

The Secretary of the Interior shall manage the monument through the Bureau of Land Management, pursuant to applicable legal authorities, to implement the purposes of this proclamation. The establishment of this monument is subject to valid existing rights.

Nothing in this proclamation shall be deemed to enlarge or diminish the jurisdiction of the State of Colorado with respect to fish and wildlife management. This proclamation does not reserve water as a matter of Federal law. Nothing in this reservation shall be construed as a relinquishment or reduction of any water use or rights reserved or appropriated by the United States on or before the date of this proclamation. The Bureau of Land Management shall work with appropriate State authorities to ensure that any water resources needed for monument purposes are available.

Nothing in this proclamation shall be deemed to enlarge or diminish the rights of any Indian tribe.

Laws, regulations, and policies followed by the Bureau of Land Management in issuing and administering grazing permits or leases on all lands under its jurisdiction shall continue to apply with regard to the lands in the monument.

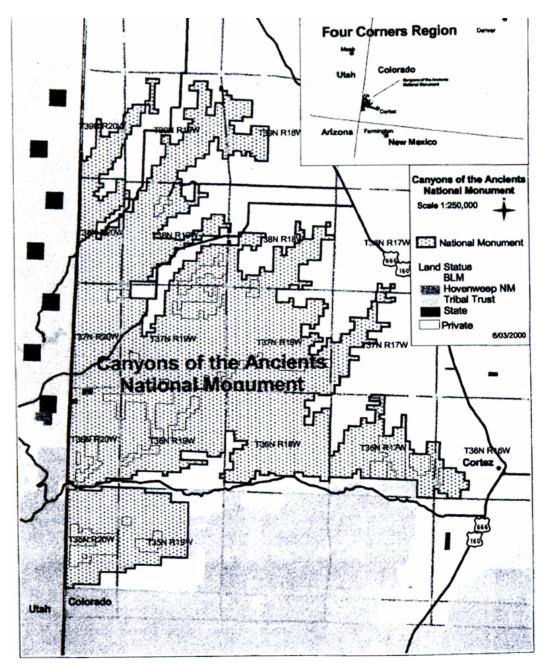
Nothing in this proclamation shall be deemed to affect the management of Hovenweep National Monument by the National Park Service (Proclamation 1654 of March 2, 1923, Proclamation 2924 of May 1, 1951, and Proclamation 2998 of November 26, 1952).

Nothing in this proclamation shall be deemed to revoke any existing withdrawal, reservation, or appropriation; however, the national monument shall be the dominant reservation.

Warning is hereby given to all unauthorized persons not to appropriate, injure, destroy, or remove any feature of this monument and not to locate or settle upon any of the lands thereof.

IN WITNESS WHEREOF, I have hereunto set my hand this ninth day of June, in the year of our Lord two thousand, and of the Independence of the United States of America the two hundred and twenty-fourth.

WILLIAM J. CLINTON



622

6. Carrizo Plain

No. 7393 January 17, 2001, 115 Stat. 2566, 16 U.S.C. 431 note 66 F.R. 7339

ESTABLISHMENT OF THE CARRIZO PLAIN NATIONAL MONUMENT

BY THE PRESIDENT OF THE UNITED STATES OF AMERICA A PROCLAMATION

Full of natural splendor and rich in human history, the majestic grasslands and stark ridges in the Carrizo Plain National Monument contain exceptional objects of scientific and historic interest. Since the mid-1800s, large portions of the grasslands that once spanned the entire four hundred mile expanse of California's nearby San Joaquin Valley and other valleys in the vicinity have been eliminated by extensive land conversion to agricultural, industrial, and urban land uses. The Carrizo Plain National Monument, which is dramatically bisected by the San Andreas Fault zone, is the largest undeveloped remnant of this ecosystem, providing crucial habitat for the long-term conservation of the many endemic plant and animal species that still inhabit the area.

The monument offers a refuge for endangered, threatened, and rare animal species such as the San Joaquin kit fox, the California condor, the blunt-nosed leopard lizard, the giant kangaroo rat, the San Joaquin antelope squirrel, the longhorn fairy shrimp, and the vernal pool fairy shrimp. It supports important populations of pronghorn antelope and tule elk. The area is also home to many rare and sensitive plant species, including the California jewelflower, the Hoover's woolly-star, the San-Joaquin woolly-threads, the pale-yellow layia, the forked fiddleneck, the Carrizo peppergrass, the Lost Hills saltbush, the Temblor buckwheat, the recurved larkspur, and the Munz's tidy-tips. Despite past human use, the size, isolation, and relatively undeveloped nature of the area make it ideal for long-term conservation of the dwindling flora and fauna characteristic of the San Joaquin Valley region.

The Carrizo Plain National Monument also encompasses Soda Lake, the largest remaining natural alkali wetland in southern California and the only closed basin within the coastal mountains. As its name suggests, Soda Lake concentrates salts as water is evaporated away, leaving white deposits of sulfates and carbonates. Despite this harsh environment, small plant and animal species are well adapted to the setting, which is also important to migratory birds. During the winter months the lake fills with water and teems with thousands of beautiful lesser sandhill cranes, long-billed curlews, and mountain plovers.

The Carrizo Plain National Monument owes its existence to the geologic processes that occur along the San Andreas Fault, where two of the Earth's five great tectonic plates slide past one another, parallel to the axis of the Plain. Shifting along the fault created the Plain by rumpling the rocks to the northeast into the Temblor Range and isolating the Plain from the rest of the San Joaquin Valley. The area is world-famous for its spectacular exposures of fault-generated landforms.

Stream valleys emerge from the adjacent mountains, only to take dramatic rightangle turns where they intersect the fault. Ponds and sags form where the ground is extended and subsides between branches of the fault. Benches form where the fault offsets valley walls. Many dramatic landscape features are products of the interplay between very rapid fault movement and slower erosion. The dry climate of the area produces low erosion rates, thereby preserving the spectacular effects of fault slip, folding, and warping. On the Plain, these fault-related events happen intermittently, but with great force. In 1857, the strongest earthquake in California's recorded history ripped through the San Andreas Fault, wrenching the western side of the Carrizo Plain National Monument thirty-one feet northward.

The area is also distinguished for its significant fossil assemblages. The Caliente Formation, exposed on the southeast side of the Caliente Range, is host to abundant and diverse terrestrial fossil mammal remains of the Miocene Epoch (from 13 million to 25 million years ago). Fossils of five North American provincial mammalian ages (Arikareean, Hemingfordian, Barstovian, Clarendonian, Hemphillian) are represented in sedimentary rocks in that formation. These terrestrial fossil remains are interlaced with marine sedimentary rocks bearing fossils of mollusks, pectens, turitellas, and oysters.

In addition to its geologic and biological wealth, the area is rich in human history. Archaeologists theorize that humans have occupied the Carrizo Plain National Monument area since the Paleo-Indian Period (circa 11,000 to 9,000 B.C.). Bedrock mortar milling features, village middens, and elaborate pictographs are the primary manifestations of prehistoric occupation. Some of these, such as the Painted Rock and Sulphur Springs rock art sites, are recognized as world class. European expeditions through the area date back to the late 1700s, with settlement beginning in the 1850s. Livestock ranching, farming, and mining activities in the last century and a half are evidenced by numerous artifacts and historic ranch properties within the area.

Section 2 of the Act of June 8, 1906 (34 Stat. 225, 16 U.S.C. 431), authorizes the President, in his discretion, to declare by public proclamation historic landmarks, historic and prehistoric structures, and other objects of historic or scientific interest that are situated upon the lands owned or controlled by the Government of the United States to be national monuments, and to reserve as a part thereof parcels of land, the limits of which in all cases shall be confined to the smallest area compatible with the proper care and management of the objects to be protected.

WHEREAS it appears that it would be in the public interest to reserve such lands as a national monument to be known as the Carrizo Plain National Monument:

NOW, THEREFORE, I, WILLIAM J. CLINTON, President of the United States of America, by the authority vested in me by section 2 of the Act of June 8, 1906 (34 Stat. 225, 16 U.S.C. 431), do proclaim that there are hereby set apart and reserved as the Carrizo Plain National Monument, for the purpose of protecting the objects identified above, all lands and interests in lands owned or controlled by the United States within the boundaries of the area described on the map entitled "Carrizo Plain National Monument" attached to and forming a part of this proclamation. The Federal land and interests in land reserved consist of approximately 204,107 acres, which is the smallest area compatible with the proper care and management of the objects to be protected.

All Federal lands and interests in lands within the boundaries of this monument are hereby appropriated and withdrawn from all forms of entry, location, selection, sale, or leasing or other disposition under the public land laws, including but not limited to withdrawal from location, entry, and patent under the mining laws, and from disposition under all laws relating to mineral and geothermal leasing, other than by exchange that furthers the protective purposes of the monument. For the purpose of protecting the objects identified above, the Secretary shall prohibit all motorized and mechanized vehicle use off road, except for emergency or authorized administrative purposes.

Lands and interests in lands within the proposed monument not owned by the United States shall be reserved as a part of the monument upon acquisition of title thereto by the United States. The Secretary of the Interior shall manage the monument through the Bureau of Land Management, pursuant to applicable legal authorities, to implement the purposes of this proclamation.

The Secretary of the Interior shall prepare a management plan that addresses the actions, including road closures or travel restrictions, necessary to protect the objects identified in this proclamation.

The establishment of this monument is subject to valid existing rights.

Nothing in this proclamation shall be deemed to enlarge or diminish the jurisdiction of the State of California with respect to fish and wildlife management.

There is hereby reserved, as of the date of this proclamation and subject to valid existing rights, a quantity of water sufficient to fulfill the purposes for which this monument is established. Nothing in this reservation shall be construed as a relinquishment or reduction of any water use or rights reserved or appropriated by the United States on or before the date of this proclamation.

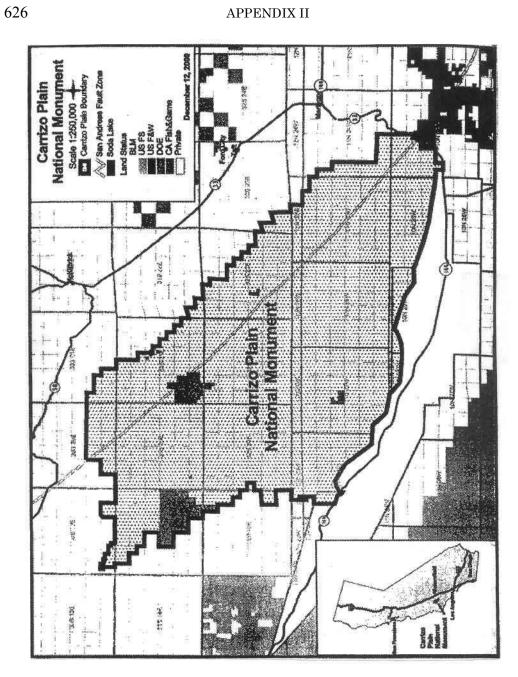
Laws, regulations, and policies followed by the Bureau of Land Management in issuing and administering grazing permits or leases on all lands under its jurisdiction shall continue to apply with regard to the lands in the monument.

Nothing in this proclamation shall be deemed to revoke any existing withdrawal, reservation, or appropriation; however, the national monument shall be the dominant reservation.

Warning is hereby given to all unauthorized persons not to appropriate, injure, destroy, or remove any feature of this monument and not to locate or settle upon any of the lands thereof.

IN WITNESS WHEREOF, I have hereunto set my hand this seventeenth day of January, in the year of our Lord two thousand one, and of the Independence of the United States of America the two hundred and twenty-fifth.

WILLIAM J. CLINTON



7. Cascade-Siskiyou

No. 7318 June 9, 2000, 114 Stat. 3323, 16 U.S.C. 431 note 65 F.R. 37249

ESTABLISHMENT OF THE CASCADE-SISKIYOU NATIONAL MONUMENT

BY THE PRESIDENT OF THE UNITED STATES OF AMERICA A PROCLAMATION

With towering fir forests, sunlit oak groves, wildflower-strewn meadows, and steep canyons, the Cascade-Siskiyou National Monument is an ecological wonder, with biological diversity unmatched in the Cascade Range. This rich enclave of natural resources is a biological crossroads—the interface of the Cascade, Klamath, and Siskiyou ecoregions, in an area of unique geology, biology, climate, and topography.

The monument is home to a spectacular variety of rare and beautiful species of plants and animals, whose survival in this region depends upon its continued ecological integrity. Plant communities present a rich mosaic of grass and shrublands, Garry and California black oak woodlands, juniper scablands, mixed conifer and white fir forests, and wet meadows. Stream bottoms support broad-leaf deciduous riparian trees and shrubs. Special plant communities include rosaceous chaparral and oak-juniper woodlands. The monument also contains many rare and endemic plants, such as Greene's Mariposa lily, Gentner's fritillary, and Bellinger's meadowfoam.

The monument supports an exceptional range of fauna, including one of the highest diversities of butterfly species in the United States. The Jenny Creek portion of the monument is a significant center of fresh water snail diversity, and is home to three endemic fish species, including a long-isolated stock of redband trout. The monument contains important populations of small mammals, reptile and amphibian species, and ungulates, including important winter habitat for deer. It also contains old growth habitat crucial to the threatened Northern spotted owl and numerous other bird species such as the western bluebird, the western meadowlark, the pileated woodpecker, the flammulated owl, and the pygmy nuthatch.

The monument's geology contributes substantially to its spectacular biological diversity. The majority of the monument is within the Cascade Mountain Range. The western edge of the monument lies within the older Klamath Mountain geologic province. The dynamic plate tectonics of the area, and the mixing of igneous, metamorphic, and sedimentary geological formations, have resulted in diverse lithologies and soils. Along with periods of geological isolation and a range of environmental conditions, the complex geologic history of the area has been instrumental in producing the diverse vegetative and biological richness seen today.

One of the most striking features of the Western Cascades in this area is Pilot Rock, located near the southern boundary of the monument. The rock is a volcanic plug, a remnant of a feeder vent left after a volcano eroded away, leaving an outstanding example of the inside of a volcano. Pilot Rock has sheer, vertical basalt faces up to 400 feet above the talus slope at its base, with classic columnar jointing created by the cooling of its andesite composition. The Siskiyou Pass in the southwest corner of the monument contains portions of the Oregon/California Trail, the region's main north/south travel route first established by Native Americans in prehistoric times, and used by Peter Skene

Ogden in his 1827 exploration for the Hudson's Bay Company. Section 2 of the Act of June 8, 1906 (34 Stat. 225, 16 U.S.C. 431), authorizes the President, in his discretion, to declare by public proclamation historic landmarks, historic and prehistoric structures, and other objects of historic or scientific interest that are situated upon the lands owned or controlled by the Government of the United States to be national monuments, and to reserve as a part thereof parcels of land, the limits of which in all cases shall be confined to the smallest area compatible with the proper care and management of the objects to be protected.

WHEREAS it appears that it would be in the public interest to reserve such lands as a national monument to be known as the Cascade-Siskiyou National Monument:

NOW, THEREFORE, I, WILLIAM J. CLINTON, President of the United States of America, by the authority vested in me by section 2 of the Act of June 8, 1906 (34 Stat. 225, 16 U.S.C. 431), do proclaim that there are hereby set apart and reserved as the Cascade-Siskiyou National Monument, for the purpose of protecting the objects identified above, all lands and interests in lands owned or controlled by the United States within the boundaries of the area described on the map entitled "Cascade-Siskiyou National Monument" attached to and forming a part of this proclamation. The Federal land and interests in land reserved consist of approximately 52,000 acres, which is the smallest area compatible with the proper care and management of the objects to be protected.

All Federal lands and interests in lands within the boundaries of this monument are hereby appropriated and withdrawn from all forms of entry, location, selection, sale, or leasing or other disposition under the public land laws, including but not limited to withdrawal from location, entry, and patent under the mining laws, and from disposition under all laws relating to mineral and geothermal leasing, other than by exchange that furthers the protective purposes of the monument.

There is hereby reserved, as of the date of this proclamation and subject to valid existing rights, a quantity of water sufficient to fulfill the purposes for which this monument is established. Nothing in this reservation shall be construed as a relinquishment or reduction of any water use or rights reserved or appropriated by the United States on or before the date of this proclamation.

The commercial harvest of timber or other vegetative material is prohibited, except when part of an authorized science-based ecological restoration project aimed at meeting protection and old growth enhancement objectives. Any such project must be consistent with the purposes of this proclamation. No portion of the monument shall be considered to be suited for timber production, and no part of the monument shall be used in a calculation or provision of a sustained yield of timber. Removal of trees from within the monument area may take place only if clearly needed for ecological restoration and maintenance or public safety.

For the purpose of protecting the objects identified above, the Secretary of the Interior shall prohibit all motorized and mechanized vehicle use off road and shall close the Schoheim Road, except for emergency or authorized administrative purposes.

Lands and interests in lands within the proposed monument not owned by the United States shall be reserved as a part of the monument upon acquisition of title thereto by the United States.

The Secretary of the Interior shall manage the monument through the Bureau of Land Management, pursuant to applicable legal authorities (including, where applicable, the Act of August 28, 1937, as amended (43 U.S.C. 1181a-1181j)), to implement the purposes of this proclamation.

The Secretary of the Interior shall prepare, within 3 years of this date, a management plan for this monument, and shall promulgate such regulations for its management as he deems appropriate. The management plan shall include appropriate transportation

planning that addresses the actions, including road closures or travel restrictions, necessary to protect the objects identified in this proclamation.

The Secretary of the Interior shall study the impacts of livestock grazing on the objects of biological interest in the monument with specific attention to sustaining the natural ecosystem dynamics. Existing authorized permits or leases may continue with appropriate terms and conditions under existing laws and regulations. Should grazing be found incompatible with protecting the objects of biological interest, the Secretary shall retire the grazing allotments pursuant to the processes of applicable law. Should grazing permits or leases be relinquished by existing holders, the Secretary shall not reallocate the forage available under such permits or for livestock grazing purposes unless the Secretary specifically finds, pending the outcome of the study, that such reallocation will advance the purposes of the proclamation.

The establishment of this monument is subject to valid existing rights.

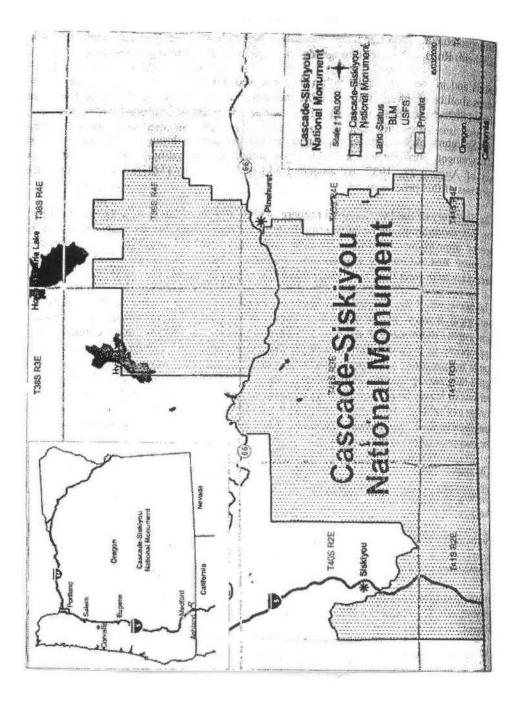
Nothing in this proclamation shall be deemed to enlarge or diminish the jurisdiction of the State of Oregon with respect to fish and wildlife management.

Nothing in this proclamation shall be deemed to revoke any existing withdrawal, reservation, or appropriation; however, the national monument shall be the dominant reservation.

Warning is hereby given to all unauthorized persons not to appropriate, injure, destroy, or remove any feature of this monument and not to locate or settle upon any of the lands thereof.

IN WITNESS WHEREOF, I have hereunto set my hand this ninth day of June, in the year of our Lord two thousand, and of the Independence of the United States of America the two hundred and twenty-fourth.

WILLIAM J. CLINTON



8. Craters of the Moon

No. 7373

November 9, 2000, 114 Stat. 3418, 16 U.S.C. 431 note, 65 F.R. 69221

BOUNDARY ENLARGEMENT OF THE CRATERS OF THE MOON NATIONAL MONUMENT

BY THE PRESIDENT OF THE UNITED STATES OF AMERICA A PROCLAMATION

The Craters of the Moon National Monument was established on May 2, 1924 (Presidential Proclamation 1694), for the purpose of protecting the unusual landscape of the Craters of the Moon lava field. This "lunar" landscape was thought to resemble that of the Moon and was described in the Proclamation as "weird and scenic landscape peculiar to itself." The unusual scientific value of the expanded monument is the great diversity of exquisitely preserved volcanic features within a relatively small area. The expanded monument includes almost all the features of basaltic volcanism, including the craters, cones, lava flows, caves, and fissures of the 65-mile-long Great Rift, a geological feature that is comparable to the great rift zones of Iceland and Hawaii. It comprises the most diverse and geologically recent part of the lava terrain that covers the southern Snake River Plain, a broad lava plain made up of innumerable basalt lava flows that erupted during the past 5 million years.

Since 1924, the monument has been expanded and boundary adjustments made through four presidential proclamations issued pursuant to the Antiquities Act (34 Stat. 225, 16 U.S.C. 431). Presidential Proclamation 1843 of July 23, 1928, expanded the monument to include certain springs for water supply and additional features of scientific interest. Presidential Proclamation 1916 of July 9, 1930, Presidential Proclamation 2499 of July 18, 1941, and Presidential Proclamation 3506 of November 19, 1962, made further adjustments to the boundaries. In 1996, a minor boundary adjustment was made by section 205 of the Omnibus Parks and Public Lands Management Act of 1996 (Public Law 104-333, 110 Stat. 4093, 4106).

This Proclamation enlarges the boundary to assure protection of the entire Great Rift volcanic zone and associated lava features, all objects of scientific interest. The Craters of the Moon, Open Crack, Kings Bowl, and Wapi crack sets and the associated Craters of the Moon, Kings Bowl, and Wapi lava fields constitute this volcanic rift zone system. Craters of the Moon is the largest basaltic volcanic field of dominantly Holocene age (less than 10,000 years old) in the conterminous United States. Each of the past eruptive episodes lasted up to several hundred years in duration and was separated from other eruptive episodes by quiet periods of several hundred years to about 3,000 years. The first eruptive episode began about 15,000 years ago and the latest ended about 2,100 years ago.

Craters of the Moon holds the most diverse and youngest part of the lava terrain that covers the southern Snake River Plain of Idaho, a broad plain made up of innumerable basalt lava flows during the past 5 million years. The most recent eruptions at the Craters of the Moon took place about 2,100 years ago and were likely witnessed by the Shoshone people, whose legend speaks of a serpent on a mountain who, angered by lightening, coiled around and squeezed the mountain until the rocks crumbled and melted, fire shot from cracks, and liquid rock flowed from the fissures as the mountain exploded. The volcanic field now lies dormant, in the latest of a series of quiet periods

that separate the eight eruptive episodes during which the 60 lava flows and 25 cinder cones of this composite volcanic field were formed. Some of the lava flows traveled distances of as much as 43 miles from their vents, and some flows diverged around areas of higher ground and rejoined downstream to form isolated islands of older terrain surrounded by new lava. These areas are called "kipukas."

The kipukas provide a window on vegetative communities of the past that have been erased from most of the Snake River Plain. In many instances, the expanse of rugged lava surrounding the small pocket of soils has protected the kipukas from people, animals, and even exotic plants. As a result, these kipukas represent some of the last nearly pristine and undisturbed vegetation in the Snake River Plain, including 700-year-old juniper trees and relict stands of sagebrush that are essential habitat for sensitive sage grouse populations. These tracts of relict vegetation are remarkable benchmarks that aid in the scientific study of changes to vegetative communities from recent human activity as well as the role of natural fire in the sagebrush steppe ecosystem.

The Kings Bowl lava field and the Wapi lava field are included in the enlarged monument. The Kings Bowl field erupted during a single fissure eruption on the southern part of the Great Rift about 2,250 years ago. This eruption probably lasted only a few hours to a few days. The field preserves explosion pits, lava lakes, squeeze-ups, basalt mounds, and an ash blanket. The Wapi field probably formed from a fissure eruption simultaneously with the eruption of the Kings Bowl field. With more prolonged activity over a period of months to a few years, the Wapi field formed a low shield volcano. The Bear Trap lava tube, located between the Craters of the Moon and the Wapi lava fields, is a cave system more than 15 miles long. The lava tube is remarkable for its length and for the number of well preserved lava-cave features, such as lava stalactites and curbs, the lava tubes and pit craters of the monument are known for their unusual preservation of winter ice and snow into the hot summer months, due to shielding from the sun and the insulating properties of the basalt.

Section 2 of the Act of June 8, 1906 (34 Stat. 225, 16 U.S.C. 431), authorizes the President, in his discretion, to declare by public proclamation historic landmarks, historic and prehistoric structures, and other objects of historic or scientific interest that are situated upon the lands owned or controlled by the Government of the United States to be national monuments, and to reserve as a part thereof parcels of land, the limits of which in all cases shall be confined to the smallest area compatible with the proper care and management of the objects to be protected.

WHEREAS it appears that it would be in the public interest to reserve such lands as an addition to the Craters of the Moon National Monument:

NOW, THEREFORE, I, William J. Clinton, President of the United States of America, by the authority vested in me by section 2 of the Act of June 8, 1906 (34 Stat. 225, 16 U.S.C. 431), do proclaim that there are hereby set apart and reserved as an addition to the Craters of the Moon National Monument, for the purpose of protecting the objects identified above, all lands and interests in lands owned or controlled by the United States within the boundaries of the area described on the map entitled "Craters of the Moon National Monument" attached to and forming a part of this proclamation. The Federal land and interests in land reserved consist of approximately 661,287 acres, which is the smallest area compatible with the proper care and management of the objects to be protected.

All Federal lands and interests in lands within the boundaries of this monument are hereby appropriated and withdrawn from all forms of entry, location, selection, sale, or leasing or other disposition under the public land laws, including but not limited to withdrawal from location, entry, and patent under the mining laws, and from disposition

under all laws relating to mineral and geothermal leasing, other than by exchange that furthers the protective purposes of the monument. For the purpose of protecting the objects identified above, the Secretary shall prohibit all motorized and mechanized vehicle use off road, except for emergency or authorized administrative purposes.

Lands and interests in lands within the proposed monument not owned by the United States shall be reserved as a part of the monument upon acquisition of title thereto by the United States.

The Secretary of the Interior shall prepare a transportation plan that addresses the actions, including road closures or travel restrictions, necessary to protect the objects identified in this proclamation.

The Secretary of the Interior shall manage the area being added to the monument through the Bureau of Land Management and the National Park Service, pursuant to legal authorities, to implement the purposes of this proclamation. The National Park Service and the Bureau of Land Management shall manage the monument cooperatively and shall prepare an agreement to share, consistent with applicable laws, whatever resources are necessary to manage properly the monument; however, the National Park Service shall have primary management authority over the portion of the monument that includes the exposed lava flows, and shall manage the area under the same laws and regulations that apply to the current monument. The Bureau of Land Management shall have primary management authority over the remaining portion of the monument, as indicated on the map entitled, "Craters of the Moon National Monument Boundary Enlargement."

Wilderness Study Areas included in the monument will continue to be managed under section 603(c) of the Federal Land Policy and Management Act of 1976 (43 U.S.C. 1701-1782).

The establishment of this monument is subject to valid existing rights.

Nothing in this proclamation shall be deemed to enlarge or diminish the jurisdiction of the State of Idaho with respect to fish and wildlife management.

This proclamation does not reserve water as a matter of Federal law. Nothing in this reservation shall be construed as a relinquishment or reduction of any water use or rights reserved or appropriated by the United States on or before the date of this proclamation. The Secretary shall work with appropriate State authorities to ensure that water resources needed for monument purposes are available.

Nothing in this proclamation shall be deemed to enlarge or diminish the rights of any Indian tribe.

Laws, regulations, and policies followed by the Bureau of Land Management in issuing and administering grazing permits or leases on all lands under its jurisdiction shall continue to apply with regard to the lands in the monument administered by the Bureau of Land Management.

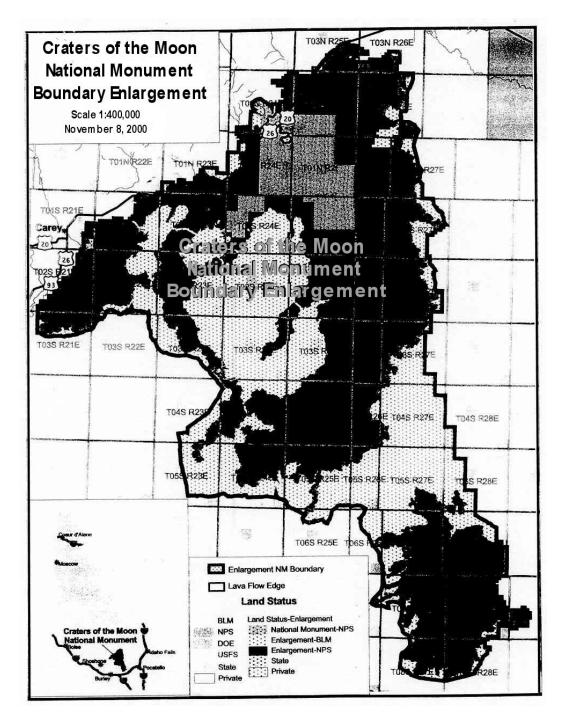
Nothing in this proclamation shall be deemed to revoke any existing withdrawal, reservation, or appropriation; however, the national monument shall be the dominant reservation.

Warning is hereby given to all unauthorized persons not to appropriate, injure, destroy, or remove any feature of this monument and not to locate or settle upon any of the lands thereof.

IN WITNESS WHEREOF, I have hereunto set my hand this ninth day of November, in the year of our Lord two thousand, and of the Independence of the United States of America the two hundred and twenty-fifth.

WILLIAM J. CLINTON

634



9. Giant Sequoia

No. 7295 April 15, 2000, 114 Stat. 3286, 16 U.S.C. 431 note 65 F.R. 24095

ESTABLISHMENT OF THE GIANT SEQUOIA NATIONAL MONUMENT

BY THE PRESIDENT OF THE UNITED STATES OF AMERICA A PROCLAMATION

The rich and varied landscape of the Giant Sequoia National Monument holds a diverse array of scientific and historic resources. Magnificent groves of towering giant sequoias, the world's largest trees, are interspersed within a great belt of coniferous forest, jeweled with mountain meadows. Bold granite domes, spires, and plunging gorges texture the landscape. The area's elevation climbs from about 2,500 to 9,700 feet over a distance of only a few miles, capturing an extraordinary number of habitats within a relatively small area. This spectrum of ecosystems is home to a diverse array of plants and animals, many of which are rare or endemic to the southern Sierra Nevada. The monument embraces limestone caverns and holds unique paleontological resources documenting tens of thousands of years of ecosystem change. The monument also has many archaeological sites recording Native American occupation and adaptations to this complex landscape, and historic remnants of early Euroamerican settlement as well as the commercial exploitation of the giant sequoias. The monument provides exemplary opportunities for biologists, geologists, paleontologists, archaeologists, and historians to study these objects.

Ancestral forms of giant sequoia were a part of the western North American landscape for millions of years. Giant sequoias are the largest trees ever to have lived, and are among the world's longest-lived trees, reaching ages of more than 3,200 years or more. Because of this great longevity, giant sequoias hold within their tree rings multimillennial records of past environmental changes such as climate, fire regimes, and consequent forest response. Only one other North American tree species, the highelevation bristlecone pine of the desert mountain ranges east of the Sierra Nevada, holds such lengthy and detailed chronologies of past changes and events.

Sequoias and their surrounding ecosystems provide a context for understanding ongoing environmental changes. For example, a century of fire suppression has led to an unprecedented failure in sequoia reproduction in otherwise undisturbed groves. Climatic change also has influenced the sequoia groves; their present highly disjunct distribution is at least partly due to generally higher summertime temperatures and prolonged summer droughts in California from about 10,000 to 4,500 years ago. During that period, sequoias were rarer than today. Only following a slight cooling and shortening of summer droughts, about 4,500 years ago, has the sequoia been able to spread and create today's groves.

These giant sequoia groves and the surrounding forest provide an excellent opportunity to understand the consequences of different approaches to forest restoration. These forests need restoration to counteract the effects of a century of fire suppression and logging. Fire suppression has caused forests to become denser in many areas, with increased dominance of shade-tolerant species. Woody debris has accumulated, causing an unprecedented buildup of surface fuels. One of the most immediate consequences of these changes is an increased hazard of wildfires of a severity that was rarely encountered in pre-Euroamerican times. Outstanding opportunities exist for studying the consequences of different approaches to mitigating these conditions and restoring natural forest resilience.

The great elevational range of the monument embraces a number of climatic zones, providing habitats for an extraordinary diversity of plant species and communities. The monument is rich in rare plants and is home to more than 200 plant species endemic to the southern Sierra Nevada mountain range, arrayed in plant communities ranging from low-elevation oak woodlands and chaparral to high-elevation subalpine forest. Numerous meadows and streams provide an interconnected web of habitats for moisture-loving species.

This spectrum of interconnected vegetation types provides essential habitat for wildlife, ranging from large, charismatic animals to less visible and less familiar forms of life, such as fungi and insects. The mid-elevation forests are dominated by massive conifers arrayed in a complex landscape mosaic, providing one of the last refugia for the Pacific fisher in California. The fisher appears to have been extirpated from the northern Sierra Nevada mountain range. The forests of the monument are also home to great gray owl, American marten, northern goshawk, peregrine falcon, spotted owl, and a number of rare amphibians. The giant sequoias themselves are the only known trees large enough to provide nesting cavities for the California condor, which otherwise must nest on cliff faces. In fact, the last pair of condors breeding in the wild was discovered in a giant sequoia that is part of the new monument. The monument's giant sequoia ecosystem remains available for the return and study of condors.

The physiography and geology of the monument have been shaped by millions of years of intensive uplift, erosion, volcanism, and glaciation. The monument is dominated by granite rocks, most noticeable as domes and spires in areas such as the Needles. The magnificent Kern Canyon forms the eastern boundary of the monument's southern unit. The canyon follows an ancient fault, forming the only major north-south river drainage in the Sierra Nevada. Remnants of volcanism are expressed as hot springs and soda springs in some drainages.

Particularly in the northern unit of the monument, limestone outcrops, remnants of an ancient seabed, are noted for their caves. Subfossil vegetation entombed within ancient woodrat middens in these caves has provided the only direct evidence of where giant sequoias grew during the Pleistocene Era, and documents substantial vegetation changes over the last 50,000 or more years. Vertebrate fossils also have been found within the middens. Other paleontological resources are found in meadow sediments, which hold detailed records of the last 10 millennia of changing vegetation, fire regimes, and volcanism in the Sierra Nevada. The multi-millennial, annual- and seasonal-resolution records of past fire regimes held in giant sequoia tree-rings are unique worldwide.

During the past 8,000 years, Native American peoples of the Sierra Nevada have lived by hunting and fishing, gathering, and trading with other people throughout the region. Archaeological sites such as lithic scatters, food-processing sites, rock shelters, village sites, petroglyphs, and pictographs are found in the monument. These sites have the potential to shed light on the roles of prehistoric peoples, including the role they played in shaping the ecosystems on which they depended.

One of the earliest recorded references to giant sequoias is found in the notes of the Walker Expedition of 1833, which described "trees of the redwood species, incredibly large \ldots ." The world became aware of giant sequoias when sections of the massive trees were transported east and displayed as curiosities for eastern audiences. Logging of giant sequoias throughout the Sierra Nevada mountain range began in 1856. Logging has continued intermittently to this day on nonfederal lands within the area of the

monument. Early entrepreneurs, seeing profit in the gigantic trees, began acquiring lands within the present monument under the Timber and Stone Act in the 1880s. Today our understanding of the history of the Hume Lake and Converse Basin areas of the monument is supported by a treasure trove of historical photographs and other documentation. These records provide a unique and unusually clear picture of more than half a century of logging that resulted in the virtual removal of most forest in some areas of the monument. Outstanding opportunities exist for studying forest resilience to largescale logging and the consequences of different approaches to forest restoration.

Section 2 of the Act of June 8, 1906 (34 Stat. 225, 16 U.S.C. 431) authorizes the President, in his discretion, to declare by public proclamation historic landmarks, historic and prehistoric structures, and other objects of historic or scientific interest that are situated upon lands owned or controlled by the Government of the United States to be national monuments, and to reserve as a part thereof parcels of land, the limits of which in all cases, shall be confined to the smallest area compatible with the proper care and management of the objects to be protected.

WHEREAS it appears that it would be in the public interest to reserve such lands as a national monument to be known as the Giant Sequoia National Monument:

NOW, THEREFORE, I, WILLIAM J. CLINTON, President of the United States of America, by the authority vested in me by section 2 of the Act of June 8, 1906 (34 Stat. 225, 16 U.S.C. 431), do proclaim that there are hereby set apart and reserved as the Giant Sequoia National Monument, for the purpose of protecting the objects identified in the above preceding paragraphs, all lands and interests in lands owned or controlled by the United States within the boundaries of the area described on the map entitled "Proposed Giant Sequoia National Monument" attached to and forming a part of this proclamation. The Federal land and interests in land reserved consist of approximately 327,769 acres, which is the smallest area compatible with the proper care and management of the objects to be protected as identified in the above preceding paragraphs.

All Federal lands and interests in lands within the boundaries of this monument are hereby appropriated and withdrawn from entry, location, selection, sale, leasing, or other disposition under the public land laws including, but not limited to, withdrawal from locating, entry, and patent under the mining laws and from disposition under all laws relating to mineral and geothermal leasing, other than by exchange that furthers the protective purposes of the monument. Lands and interests in lands within the boundaries of the monument not owned by the United States shall be reserved as a part of the monument upon acquisition of title thereto by the United States.

The establishment of this monument is subject to valid existing rights.

Timber sales under contract as of the date of the proclamation and timber sales with a decision notice signed after January 1, 1999, but prior to December 31, 1999, may be completed consistent with the terms of the decision notice and contract. No portion of the monument shall be considered to be suited for timber production, and no part of the monument shall be used in a calculation or provision of a sustained yield of timber from the Sequoia National Forest. Removal of trees, except for personal use fuel wood, from within the monument area may take place only if clearly needed for ecological restoration and maintenance or public safety.

The Secretary of Agriculture shall manage the monument, along with the underlying Forest, through the Forest Service, pursuant to applicable legal authorities, to implement the purposes and provisions of this proclamation. The Secretary of Agriculture shall prepare, within 3 years of this date, a management plan for this monument, and shall promulgate such regulations for its management as deemed appropriate. The plan will provide for and encourage continued public and recreational access and use consistent with the purposes of the monument.

Unique scientific and ecological issues are involved in management of giant sequoia groves, including groves located in nearby and adjacent lands managed by the Bureau of Land Management and the National Park Service. The Secretary, in consultation with the National Academy of Sciences, shall appoint a Scientific Advisory Board to provide scientific guidance during the development of the initial management plan. Board membership shall represent a range of scientific disciplines pertaining to the objects to be protected, including, but not necessarily limited to, the physical, biological, and social sciences.

The Secretary, through the Forest Service, shall, in developing any management plans and any management rules and regulations governing the monument, consult with the Secretary of the Interior, through the Bureau of Land Management and the National Park Service. The final decision to issue any management plans and any management rules and regulations rests with the Secretary of Agriculture. Management plans or rules and regulations developed by the Secretary of the Interior governing uses within national parks or other national monuments administered by the Secretary of the Interior shall not apply within the Giant Sequoia National Monument.

The management plan shall contain a transportation plan for the monument that provides for visitor enjoyment and understanding about the scientific and historic objects in the monument, consistent with their protection. For the purposes of protecting the objects included in the monument, motorized vehicle use will be permitted only on designated roads, and non-motorized mechanized vehicle use will be permitted only on designated roads and trails, except for emergency or authorized administrative purposes or to provide access for persons with disabilities. No new roads or trails will be authorized within the monument except to further the purposes of the monument. Prior to the issuance of the management plan, existing roads and trails may be closed or altered to protect the objects of interest in the monument, and motorized vehicle use will be permitted on trails until but not after December 31, 2000.

Nothing in this proclamation shall be deemed to diminish or enlarge the jurisdiction of the State of California with respect to fish and wildlife management.

There is hereby reserved, as of the date of this proclamation and subject to valid existing rights, a quantity of water sufficient to fulfill the purposes for which this monument is established. Nothing in this reservation shall be construed as a relinquishment or reduction of any water use or rights reserved or appropriated by the United States on or before the date of this proclamation.

Laws, regulations, and policies pertaining to administration by the Department of Agriculture of grazing permits and timber sales under contract as of the date of this proclamation on National Forest System lands within the boundaries of the monument shall continue to apply to lands within the monument.

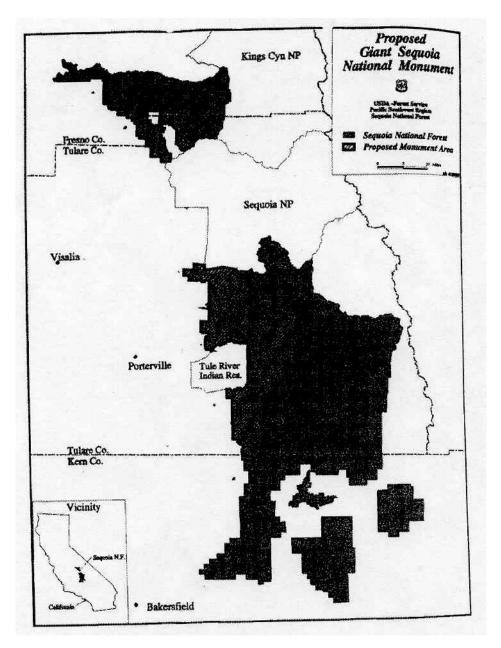
Nothing in this proclamation shall be deemed to affect existing special use authorizations; existing uses shall be governed by applicable laws, regulations, and management plans.

Nothing in this proclamation shall be deemed to revoke any existing withdrawal, reservation, or appropriation; however, the national monument shall be the dominant reservation.

Warning is hereby given to all unauthorized persons not to appropriate, injure, destroy, or remove any feature of this monument and not to locate or settle upon any of the lands thereof.

IN WITNESS WHEREOF, I have hereunto set my hand this fifteenth day of April, in the year of our Lord two thousand, and of the Independence of the United States of America the two hundred and twenty fourth.

WILLIAM J. CLINTON



10. Gila Cliff Dwellings

No. 3467

April 17, 1962, 76 Stat. 1465, 16 U.S.C. 431 note 27 F.R. 3791

ADDITION TO GILA CLIFF DWELLINGS NATIONAL MONUMENT

BY THE PRESIDENT OF THE UNITED STATES OF AMERICA A PROCLAMATION

WHEREAS the Gila Cliff Dwellings National Monument in the State of New Mexico, established by Proclamation No. 781 of November 16, 1907, was reserved and set apart for its scientific and educational interest, being the best representation of the Cliff Dwellers' remains of that region; and

WHEREAS approximately three hundred and seventy-five acres of land near the present boundaries of the monument, under the jurisdiction of the Forest Service, Department of Agriculture, contain additional cliff dwellings and pit-house sites which are needed to round out the interpretive story of the Gila Cliff Dwellings National Monument; and

WHEREAS it appears that the public interest would be promoted by adding to the Gila Cliff Dwellings National Monument these lands now within the Gila National Forest; and

WHEREAS these lands are essential for the proper care, management, protection, interpretation, and preservation of the Gila Cliff Dwellings National Monument:

NOW, THEREFORE, I, JOHN F. KENNEDY, President of the United States of America, under and by virtue of the authority vested in me by section 2 of the Act of Congress approved June 8, 1906 (34 Stat. 225; 16 U.S.C. 431),¹ do hereby proclaim that, subject to any valid interest or rights, the following-described tract of land, which comprises the original site of the monument and the additional lands needed for the purposes stated above, shall constitute the Gila Cliff Dwellings National Monument:

"T. 12 S., R. 14 W., N. Mex. Prin. Mer. Detached Section—T.J. Ruins

"Section 25

Social 20 S1/2 S1/2 SW 1/4 NE1/4 SE1/4 SE1/4 SE1/4 NW1/4 NE1/4 NE1/4 NE1/4 SW1/4 E1/2 W1/2 SE1/4 NE1/4 SW1/4 E1/2 SE1/4 NE1/4 NE1/4 SW1/4 E1/2 NE 1/4 SE1/4 NE1/4 SW1/4 N1/2 NW1/4 SE1/4 N1/2 S1/2 NW1/4 SE1/4 N1/2 S1/2 S1/2 NW1/4 SE1/4 "Gila Cliff Dwelling Area "Section 22 S1/2 SE1/4

¹ 16 U.S.C.A. § 431.

SE1/4 SW1/4 "Section 27 NE1/4 E1/2 NW1/4 NE1/4 SW1/4 N1/2 SE1/4

Proclamation No. 781 of November 16, 1907 (35 Stat. 2162) establishing the Gila Cliff Dwellings National Monument is amended accordingly.

The lands which pursuant to this proclamation comprise the Gila Cliff Dwellings National Monument hereafter shall not be administered as a part of the Gila National Forest and they are hereby transferred to the administrative jurisdiction of the Department of the Interior.

The lands described above shall be subject to all the laws and regulations applicable to the Gila Cliff Dwellings National Monument: *Provided*, That any of the lands reserved for such national monument which lie within 150 feet, by horizontal measurement, of the center of the West Fork of the Gila River shall be available to the Secretary of Agriculture as a route of ingress to or egress from the Gila National Forest and he may place such trails or roads thereon and permit such use thereof as he may find desirable or necessary for administration and protection of the national forest and utilization of the resources thereof, including use by the general public for passage and transportation of property for use on national forest lands. Public use of the area within 150 horizontal feet of the center of the West Fork of the Gila River is to be in accordance with such conditions of use as the Secretary of Agriculture, after consultation with the Secretary of the Interior, finds necessary or desirable.

Warning is hereby expressly given to all unauthorized persons not to appropriate, injure, destroy, or remove any of the features or objects of this monument and not to locate or settle upon any of the lands reserved by this proclamation.

IN WITNESS WHEREOF, I have hereunto set my hand and caused the Seal of the United States of America to be affixed.

DONE at the City of Washington this seventeenth day of April in the year of our Lord nineteen hundred and sixty-two and of the Independence of the United States [SEAL] of America the one hundred and eighty-sixth.

JOHN F. KENNEDY

By the President: DEAN RUSK Secretary of State.

11. Grand Canyon-Parashant

No. 7265

January 11, 2000, 114 Stat. 3236, 16 U.S.C. 431 note 65 F.R. 2825

ESTABLISHMENT OF THE GRAND CANYON-PARASHANT NATIONAL MONUMENT

BY THE PRESIDENT OF THE UNITED STATES OF AMERICA A PROCLAMATION

The Grand Canyon-Parashant National Monument is a vast, biologically diverse, impressive landscape encompassing an array of scientific and historic objects. This remote area of open, undeveloped spaces and engaging scenery is located on the edge of one of the most beautiful places on earth, the Grand Canyon. Despite the hardships created by rugged isolation and the lack of natural waters, the monument has a long and rich human history spanning more than 11,000 years, and an equally rich geologic history spanning almost 2 billion years. Full of natural splendor and a sense of solitude, this area remains remote and unspoiled, qualities that are essential to the protection of the scientific and historic resources it contains.

The monument is a geological treasure. Its Paleozoic and Mesozoic sedimentary rock layers are relatively undeformed and unobscured by vegetation, offering a clear view to understanding the geologic history of the Colorado Plateau. Deep canyons, mountains, and lonely buttes testify to the power of geological forces and provide colorful vistas. A variety of formations have been exposed by millennia of erosion by the Colorado River. The Cambrian, Devonian, and Mississippian formations (Muav Limestone, Temple Butte Formation, and the Redwall Limestone) are exposed at the southern end of the lower Grand Wash Cliffs. The Pennsylvanian and Permian formations (Calville Limestone, Esplanade Sandstone, Hermit Shale, Toroweap Formation, and the Kaibab Formation) are well exposed within the Parashant, Andrus, and Whitmore Canyons, and on the Grand Gulch Bench. The Triassic Chinle and Moenkopi Formations are exposed on the Shivwits Plateau, and the purple, pink, and white shale, mudstone, and sandstone of the Triassic Chinle Formation are exposed in Hells Hole.

The monument encompasses the lower portion of the Shivwits Plateau, which forms an important watershed for the Colorado River and the Grand Canyon. The Plateau is bounded on the west by the Grand Wash Cliffs and on the east by the Hurricane Cliffs. These cliffs, formed by large faults that sever the Colorado Plateau slicing north to south through the region, were and are major topographic barriers to travel across the area. The Grand Wash Cliffs juxtapose the colorful, lava-capped Precambrian and Paleozoic strata of the Grand Canyon against the highly faulted terrain, recent lake beds, and desert volcanic peaks of the down-dropped Grand Wash trough. These cliffs, which consist of lower and upper cliffs separated by the Grand Gulch Bench, form a spectacular boundary between the basin and range and the Colorado Plateau geologic provinces. At the south end of the Shivwits Plateau are several important tributaries to the Colorado River, including the rugged and beautiful Parashant, Andrus, and Whitmore canyons.

The Plateau here is capped by volcanic rocks with an array of cinder cones and basalt flows, ranging in age from 9 million to only about 1000 years old. Lava from the Whitmore and Toroweap areas flowed into the Grand Canyon and dammed the river many times over the past several million years. The monument is pocketed with sinkholes and breccia pipes, structures associated with volcanism and the collapse of underlying rock layers through ground water dissolution.

Fossils are abundant in the monument. Among these are large numbers of invertebrate fossils, including bryozoans and brachiopods located in the Calville limestone of the Grand Wash Cliffs, and brachiopods, pelecypods, fenestrate bryozoa, and crinoid ossicles in the Toroweap and Kaibab formations of Whitmore Canyon. There are also sponges in nodules and pectenoid pelecypods throughout the Kaibab formation of Parashant Canyon.

The Grand Canyon-Parashant National Monument contains portions of geologic faults, including the Dellenbaugh fault, which cuts basalt flows dated 6 to 7 million years old, the Toroweap fault, which has been active within the last 30,000 years, the Hurricane fault, which forms the Hurricane Cliffs and extends over 150 miles across northern Arizona and into Utah, and the Grand Wash fault, which bounds the west side of the Shivwits Plateau and has approximately 15,000 feet of displacement across the monument.

Archaeological evidence shows much human use of the area over the past centuries. Because of their remoteness and the lack of easy road access, the sites in this area have experienced relatively little vandalism. Their good condition distinguishes them from many prehistoric resources in other areas. Prehistoric use is documented by irreplaceable rock art images, quarries, villages, watchtowers, agricultural features, burial sites, caves, rockshelters, trails, and camps. Current evidence indicates that the monument was utilized by small numbers of hunter-gatherers during the Archaic Period (7000 B.C. to 300 B.C.). Population and utilization of the monument increased during the Ancestral Puebloan Period from the Basketmaker II Phase through the Pueblo II Phase (300 B.C. to 1150 A.D.), as evidenced by the presence of pit houses, habitation rooms, agricultural features, and pueblo structures. Population size decreased during the Pueblo III Phase (1150 A.D. to 1225 A.D.). Southern Paiute groups replaced the Pueblo groups and were occupying the monument at the time of Euro-American contact. Archeological sites in the monument include large concentrations of ancestral Puebloan (Anasazi or Hitsatsinom) villages, a large, intact Pueblo II village, numerous archaic period archeological sites, ancestral Puebloan sites, and Southern Paiute sites. The monument also contains areas of importance to existing Indian tribes.

In 1776, the Escalante-Dominguez expedition of Spanish explorers passed near Mount Trumbull. In the first half of the 19th century, Jedediah Smith, Antonio Armiijo, and John C. Fremont explored portions of this remote area. Jacob Hamblin, a noted Mormon pioneer, explored portions of the Shivwits Plateau in 1858 and, with John Wesley Powell, in the 1870s. Clarence Dutton completed some of the first geological explorations of this area and provided some of the most stirring written descriptions.

Having traversed this area by wagon at the request of the territorial legislature, Sharlot Hall recommended it for inclusion within the State of Arizona when it gained Statehood in 1912. Early historic sawmills provided timber that was hauled 70 miles along the Temple Trail wagon road from Mt. Trumbull down the Hurricane Cliffs to St. George, Utah. Ranch structures and corrals, fences, water tanks, and the ruins of sawmills are scattered across the monument and tell the stories of the remote family ranches and the lifestyles of early homesteaders. There are several old mining sites dating from the 1870s, showing the history of mining during the late 19th and early 20th centuries. The remote and undeveloped nature of the monument protects these historical sites in nearly their original context. The monument also contains outstanding biological resources preserved by remoteness and limited travel corridors. The monument is the junction of two physiographic ecoregions: the Mojave Desert and the Colorado Plateau. Individually, these regions contain ecosystems extreme to each other, ranging from stark, arid desert to complex, dramatic higher elevation plateaus, tributaries, and rims of the Grand Canyon. The western margin of the Shivwits Plateau marks the boundary between the Sonoran/Mojave/Great Basin floristic provinces to the west and south, and the Colorado Plateau province to the northeast. This intersection of these biomes is a distinctive and remarkable feature.

Riparian corridors link the plateau to the Colorado River corridor below, allowing wildlife movement and plant dispersal. The Shivwits Plateau is in an arid environment with between 14 to 18 inches of precipitation a year. Giant Mojave Yucca cacti proliferate in undisturbed conditions throughout the monument. Diverse wildlife inhabit the monument, including a trophy-quality mule deer herd, Kaibab squirrels, and wild turkey. There are numerous threatened or endangered species as well, including the Mexican spotted owl, the California condor, the desert tortoise, and the southwestern willow flycatcher. There are also candidate or sensitive species, including the spotted bat, the western mastiff bat, the Townsend's big eared bat, and the goshawk, as well as two federally recognized sensitive rare plant species: Penstemon distans and Rosa stellata. The ponderosa pine ecosystem in the Mt. Trumbull area is a biological resource of scientific interest, which has been studied to gain important insights regarding dendroclimatic reconstruction, fire history, forest structure change, and the long-term persistence and stability of presettlement pine groups.

Section 2 of the Act of June 8, 1906 (34 Stat. 225, 16 U.S.C. 431) authorizes the President, in his discretion, to declare by public proclamation historic landmarks, historic and prehistoric structures, and other objects of historic or scientific interest that are situated upon the lands owned or controlled by the Government of the United States to be national monuments, and to reserve as a part thereof parcels of land, the limits of which in all cases shall be confined to the smallest area compatible with the proper care and management of the objects to be protected.

WHEREAS it appears that it would be in the public interest to reserve such lands as a national monument to be known as the Grand Canyon-Parashant National Monument:

NOW, THEREFORE, I, WILLIAM J. CLINTON, President of the United States of America, by the authority vested in me by section 2 of the Act of June 8, 1906 (34 Stat. 225, 16 U.S.C. 431), do proclaim that there are hereby set apart and reserved as the Grand Canyon-Parashant National Monument, for the purpose of protecting the objects identified above, all lands and interests in lands owned or controlled by the United States within the boundaries of the area described on the map entitled "Grand Canyon-Parashant National Monument" attached to and forming a part of this proclamation. The Federal land and interests in land reserved consist of approximately 1,014,000 acres, which is the smallest area compatible with the proper care and management of the objects to be protected.

For the purpose of protecting the objects identified above, all motorized and mechanized vehicle use off road will be prohibited, except for emergency or authorized administrative purposes.

Nothing in this proclamation shall be deemed to enlarge or diminish the jurisdiction of the State of Arizona with respect to fish and wildlife management.

The establishment of this monument is subject to valid existing rights.

All Federal lands and interests in lands within the boundaries of this monument are hereby appropriated and withdrawn from all forms of entry, location, selection, sale, or leasing or other disposition under the public land laws, including but not limited to withdrawal from location, entry, and patent under the mining laws, and from disposition under all laws relating to mineral and geothermal leasing, other than by exchange that furthers the protective purposes of the monument. Sale of vegetative material is permitted only if part of an authorized science-based ecological restoration project. Lands and interests in lands within the proposed monument not owned by the United States shall be reserved as a part of the monument upon acquisition of title thereto by the United States.

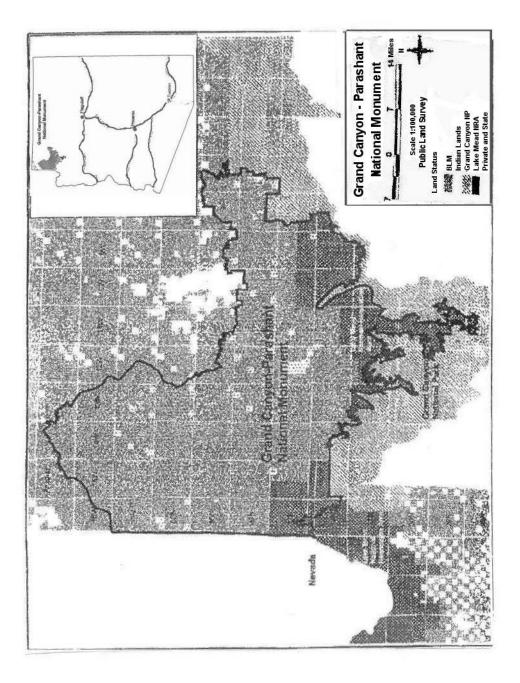
This proclamation does not reserve water as a matter of Federal law nor relinquish any water rights held by the Federal Government existing on this date. The Federal land managing agencies shall work with appropriate State authorities to ensure that water resources needed for monument purposes are available.

The Secretary of the Interior shall manage the monument through the Bureau of Land Management and the National Park Service, pursuant to applicable legal authorities, to implement the purposes of this proclamation. The National Park Service and the Bureau of Land Management shall manage the monument cooperatively and shall prepare an agreement to share, consistent with applicable laws, whatever resources are necessary to properly manage the monument; however, the National Park Service shall continue to have primary management authority over the portion of the monument within the Lake Mead National Recreation Area, and the Bureau of Land Management shall have primary management authority over the remaining portion of the monument.

The Bureau of Land Management shall continue to issue and administer grazing leases within the portion of the monument within the Lake Mead National Recreation Area, consistent with the Lake Mead National Recreation Area authorizing legislation. Laws, regulations, and policies followed by the Bureau of Land Management in issuing and administering grazing leases on all lands under its jurisdiction shall continue to apply to the remaining portion of the monument.

Nothing in this proclamation shall be deemed to revoke any existing withdrawal, reservation, or appropriation; however, the national monument shall be the dominant reservation. Warning is hereby given to all unauthorized persons not to appropriate, injure, destroy, or remove any feature of this monument and not to locate or settle upon any of the lands thereof.

IN WITNESS WHEREOF, I have hereunto set my hand this eleventh day of January, in the year of our Lord two thousand, and of the Independence of the United States of America the two hundred and twenty-fourth.



12. Grand-Staircase-Escalante

No. 6920 September 18, 1996, 110 Stat. 4561, 16 U.S.C. 431 note 61 F.R. 50223

ESTABLISHMENT OF THE GRAND STAIRCASE-ESCALANTE NATIONAL MONUMENT

BY THE PRESIDENT OF THE UNITED STATES OF AMERICA A PROCLAMATION

The Grand Staircase-Escalante National Monument's vast and austere landscape embraces a spectacular array of scientific and historic resources. This high, rugged, and remote region, where bold plateaus and multi-hued cliffs run for distances that defy human perspective, was the last place in the continental United States to be mapped. Even today, this unspoiled natural area remains a frontier, a quality that greatly enhances the monument's value for scientific study. The monument has a long and dignified human history: it is a place where one can see how nature shapes human endeavors in the American West, where distance and aridity have been pitted against our dreams and courage. The monument presents exemplary opportunities for geologists, paleontologists, archeologists, historians, and biologists.

The monument is a geologic treasure of clearly exposed stratigraphy and structures. The sedimentary rock layers are relatively undeformed and unobscured by vegetation, offering a clear view to understanding the processes of the earth's formation. A wide variety of formations, some in brilliant colors, have been exposed by millennia of erosion. The monument contains significant portions of a vast geologic stairway, named the Grand Staircase by pioneering geologist Clarence Dutton, which rises 5,500 feet to the rim of Bryce Canyon in an unbroken sequence of great cliffs and plateaus. The monument includes the rugged canyon country of the upper Paria Canyon system, major components of the White and Vermilion Cliffs and associated benches, and the Kaiparowits Plateau. That Plateau encompasses about 1,600 square miles of sedimentary rock and consists of successive south-to-north ascending plateaus or benches, deeply cut by steep-walled canyons. Naturally burning coal seams have scorched the tops of the Burning Hills brick-red.

Another prominent geological feature of the plateau is the East Kaibab Monocline, known as the Cockscomb. The monument also includes the spectacular Circle Cliffs and part of the Waterpocket Fold, the inclusion of which completes the protection of this geologic feature begun with the establishment of Capitol Reef National Monument in 1938 (Proclamation No. 2246, 50 Stat. 1856). The monument holds many arches and natural bridges, including the 130-foot-high Escalante Natural Bridge, with a 100 foot span, and Grosvenor Arch, a rare "double arch." The upper Escalante Canyons, in the northeastern reaches of the monument, are distinctive: in addition to several major arches and natural bridges, vivid geological features are laid bare in narrow, serpentine canyons, where erosion has exposed sandstone and shale deposits in shades of red, maroon, chocolate, tan, gray, and white. Such diverse objects make the monument outstanding for purposes of geologic study.

The monument includes world class paleontological sites. The Circle Cliffs reveal remarkable specimens of petrified wood, such as large unbroken logs exceeding 30 feet in length. The thickness, continuity and broad temporal distribution of the Kaiparowits

Plateau's stratigraphy provide significant opportunities to study the paleontology of the late Cretaceous Era. Extremely significant fossils, including marine and brackish water mollusks, turtles, crocodilians, lizards, dinosaurs, fishes, and mammals, have been recovered from the Dakota, Tropic Shale and Wahweap Formations, and the Tibbet Canyon, Smoky Hollow and John Henry members of the Straight Cliffs Formation. Within the monument, these formations have produced the only evidence in our hemisphere of terrestrial vertebrate fauna, including mammals, of the Cenomanian-Santonian ages. This sequence of rocks, including the overlaying Wahweap and Kaiparowits formations, contains one of the best and most continuous records of Late Cretaceous terrestrial life in the world.

Archeological inventories carried out to date show extensive use of places within the monument by ancient Native American cultures. The area was a contact point for the Anasazi and Fremont cultures, and the evidence of this mingling provides a significant opportunity for archeological study. The cultural resources discovered so far in the monument are outstanding in their variety of cultural affiliation, type and distribution. Hundreds of recorded sites include rock art panels, occupation sites, campsites and granaries. Many more undocumented sites that exist within the monument are of significant scientific and historic value worthy of preservation for future study.

The monument is rich in human history. In addition to occupations by the Anasazi and Fremont cultures, the area has been used by modern tribal groups, including the Southern Paiute and Navajo. John Wesley Powell's expedition did initial mapping and scientific field work in the area in 1872. Early Mormon pioneers left many historic objects, including trails, inscriptions, ghost towns such as the Old Paria townsite, rock houses, and cowboy line camps, and built and traversed the renowned Hole-in-the-Rock Trail as part of their epic colonization efforts. Sixty miles of the Trail lie within the monument, as does Dance Hall Rock, used by intrepid Mormon pioneers and now a National Historic Site.

Spanning five life zones from low-lying desert to coniferous forest, with scarce and scattered water sources, the monument is an outstanding biological resource. Remoteness, limited travel corridors and low visitation have all helped to preserve intact the monument's important ecological values. The blending of warm and cold desert floras, along with the high number of endemic species, place this area in the heart of perhaps the richest floristic region in the Intermountain West. It contains an abundance of unique, isolated communities such as hanging gardens, tinajas, and rock crevice, canyon bottom, and dunal pocket communities, which have provided refugia for many ancient plant species for millennia. Geologic uplift with minimal deformation and subsequent downcutting by streams have exposed large expanses of a variety of geologic strata, each with unique physical and chemical characteristics. These strata are the parent material for a spectacular array of unusual and diverse soils that support many different vegetative communities and numerous types of endemic plants and their pollinators. This presents an extraordinary opportunity to study plant speciation and community dynamics independent of climatic variables. The monument contains an extraordinary number of areas of relict vegetation, many of which have existed since the Pleistocene, where natural processes continue unaltered by man. These include relict grasslands, of which No Mans Mesa is an outstanding example, and pinon-juniper communities containing trees up to 1,400 years old. As witnesses to the past, these relict areas establish a baseline against which to measure changes in community dynamics and biogeochemical cycles in areas impacted by human activity. Most of the ecological communities contained in the monument have low resistance to, and slow recovery from, disturbance. Fragile cryptobiotic crusts, themselves of significant biological interest, play a critical role throughout the monument, stabilizing the highly erodible desert soils and

providing nutrients to plants. An abundance of packrat middens provides insight into the vegetation and climate of the past 25,000 years and furnishes context for studies of evolution and climate change. The wildlife of the monument is characterized by a diversity of species. The monument varies greatly in elevation and topography and is in a climatic zone where northern and southern habitat species intermingle. Mountain lion, bear, and desert bighorn sheep roam the monument. Over 200 species of birds, including bald eagles and peregrine falcons, are found within the area. Wildlife, including neotropical birds, concentrate around the Paria and Escalante Rivers and other riparian corridors within the monument.

Section 2 of the Act of June 8, 1906 (34 Stat. 225, 16 U.S.C. 431) authorizes the President, in his discretion, to declare by public proclamation historic landmarks, historic and prehistoric structures, and other objects of historic or scientific interest that are situated upon the lands owned or controlled by the Government of the United States to be national monuments, and to reserve as a part thereof parcels of land, the limits of which in all cases shall be confined to the smallest area compatible with the proper care and management of the objects to be protected.

NOW, THEREFORE, I, WILLIAM J. CLINTON, President of the United States of America, by the authority vested in me by section 2 of the Act of June 8, 1906 (34 Stat. 225, 16 U.S.C. 431), do proclaim that there are hereby set apart and reserved as the Grand Staircase-Escalante National Monument, for the purpose of protecting the objects identified above, all lands and interests in lands owned or controlled by the United States within the boundaries of the area described on the document entitled "Grand Staircase-Escalante National Monument" attached to and forming a part of this proclamation. The Federal land and interests in land reserved consist of approximately 1.7 million acres, which is the smallest area compatible with the proper care and management of the objects to be protected.

All Federal lands and interests in lands within the boundaries of this monument are hereby appropriated and withdrawn from entry, location, selection, sale, leasing, or other disposition under the public land laws, other than by exchange that furthers the protective purposes of the monument. Lands and interests in lands not owned by the United States shall be reserved as a part of the monument upon acquisition of title thereto by the United States.

The establishment of this monument is subject to valid existing rights.

Nothing in this proclamation shall be deemed to diminish the responsibility and authority of the State of Utah for management of fish and wildlife, including regulation of hunting and fishing, on Federal lands within the monument.

Nothing in this proclamation shall be deemed to affect existing permits or leases for, or levels of, livestock grazing on Federal lands within the monument; existing grazing uses shall continue to be governed by applicable laws and regulations other than this proclamation.


Nothing in this proclamation shall be deemed to revoke any existing withdrawal, reservation, or appropriation; however, the national monument shall be the dominant reservation.

The Secretary of the Interior shall manage the monument through the Bureau of Land Management, pursuant to applicable legal authorities, to implement the purposes of this proclamation. The Secretary of the Interior shall prepare, within 3 years of this date, a management plan for this monument, and shall promulgate such regulations for its management as he deems appropriate. This proclamation does not reserve water as a matter of Federal law. I direct the Secretary to address in the management plan the extent to which water is necessary for the proper care and management of the objects of

this monument and the extent to which further action may be necessary pursuant to Federal or State law to assure the availability of water.

Warning is hereby given to all unauthorized persons not to appropriate, injure, destroy, or remove any feature of this monument and not to locate or settle upon any of the lands thereof.

IN WITNESS WHEREOF, I have hereunto set my hand this eighteenth day of September, in the year of our Lord nineteen hundred and ninety-six, and of the Independence of the United States of America the two hundred and twenty-first.



Billing code 3195-01-C

13. Hanford Reach

No. 7319 June 9, 2000, 114 Stat. 3327, 16 U.S.C. 431 note 65 F.R. 37253

ESTABLISHMENT OF THE HANFORD REACH NATIONAL MONUMENT

BY THE PRESIDENT OF THE UNITED STATES OF AMERICA A PROCLAMATION

The Hanford Reach National Monument is a unique and biologically diverse landscape, encompassing an array of scientific and historic objects. This magnificent area contains an irreplaceable natural and historic legacy, preserved by unusual circumstances. Maintained as a buffer area in a Federal reservation conducting nuclear weapons development and, more recently, environmental cleanup activities, with limits on development and human use for the past 50 years, the monument is now a haven for important and increasingly scarce objects of scientific and historic interest. Bisected by the stunning Hanford Reach of the Columbia River, the monument contains the largest remnant of the shrub-steppe ecosystem that once blanketed the Columbia River Basin. The monument is also one of the few remaining archaeologically rich areas in the western Columbia Plateau, containing well-preserved remnants of human history spanning more than 10,000 years. The monument is equally rich in geologic history, with dramatic landscapes that reveal the creative forces of tectonic, volcanic, and erosive power.

The monument is a biological treasure, embracing important riparian, aquatic, and upland shrub-steppe habitats that are rare or in decline in other areas. Within its mosaic of habitats, the monument supports a wealth of increasingly uncommon native plant and animal species, the size and diversity of which is unmatched in the Columbia Basin. Migrating salmon, birds, and hundreds of other native plant and animal species rely on its natural ecosystems.

The monument includes the 51-mile long "Hanford Reach," the last free-flowing, nontidal stretch of the Columbia River. The Reach contains islands, riffles, gravel bars, oxbow ponds, and backwater sloughs that support some of the most productive spawning areas in the Northwest, where approximately 80 percent of the upper Columbia Basin's fall chinook salmon spawn. It also supports healthy runs of naturally-spawning sturgeon and other highly-valued fish species. The loss of other spawning grounds on the Columbia and its tributaries has increased the importance of the Hanford Reach for fisheries.

The monument contains one of the last remaining large blocks of shrub-steppe ecosystems in the Columbia River Basin, supporting an unusually high diversity of native plant and animal species. A large number of rare and sensitive plant species are found dispersed throughout the monument. A recent inventory resulted in the discovery of two plant species new to science, the Umtanum desert buckwheat and the White Bluffs bladderpod. Fragile microbiotic crusts, themselves of biological interest, are well developed in the monument and play an important role in stabilizing soils and providing nutrients to plants. The monument contains significant breeding populations of nearly all steppe and shrub-steppe dependent birds, including the loggerhead shrike, the sage sparrow, the sage thrasher, and the ferruginous hawk. The Hanford Reach and surrounding wetlands provide important stopover habitat for migratory birds, as well as habitat for many resident species. The area is important wintering habitat for bald eagles, white pelicans, and many species of waterfowl such as mallards, green-winged teal, pintails, goldeneye, gadwall, and buffleheads. The monument's bluff habitats provide valuable nesting sites for several bird species, including prairie falcons, and important perch sites for raptors such as peregrine falcons.

Many species of mammals are also found within the monument, including elk, beaver, badgers, and bobcats. Insect populations, though less conspicuous, include species that have been lost elsewhere due to habitat conversion, fragmentation, and application of pesticides. A recent biological inventory uncovered 41 species and 2 subspecies of insects new to science and many species not before identified in the State of Washington. Such rich and diverse insect populations are important to supporting the fauna in the monument.

In addition to its vital biological resources, the monument contains significant geological and paleontological objects. The late-Miocene to late-Pliocene Ringold Formation, known as the White Bluffs, was formed from river and lake sediments deposited by the ancestral Columbia River and its tributaries. These striking cliffs form the eastern bank of the Columbia for nearly half of the length of the Reach, and are significant for the mammalian fossils that they contain. Fossil remains from rhinoceros, camel, and mastodon, among others, have been found within these bluffs.

The Hanford Dune Field, located on the western shore of the Columbia in the southeastern part of the monument, is also of geologic significance. This active area of migrating barchan dunes and partially stabilized transverse dunes rises 10 to 16 feet above the ground, creating sandy habitats ranging from 2 to several hundred acres in size.

The monument also contains important archaeological and historic information. More than 10,000 years of human activity in this largely arid environment have left extensive archaeological deposits. Areas upland from the river show evidence of concentrated human activity, and recent surveys indicate extensive use of arid lowlands for hunting. Hundreds of prehistoric archaeological sites have been recorded, including the remains of pithouses, graves, spirit quest monuments, hunting camps, game drive complexes, quarries, and hunting and kill sites. A number of Native American groups still have cultural ties to the monument. The monument also contains some historic structures and other remains from more recent human activities, including homesteads from small towns established along the riverbanks in the early 20th century.

Section 2 of the Act of June 8, 1906 (34 Stat. 225, 16 U.S.C. 431), authorizes the President, in his discretion, to declare by public proclamation historic landmarks, historic and prehistoric structures, and other objects of historic or scientific interest that are situated upon the lands owned or controlled by the Government of the United States to be national monuments, and to reserve as a part thereof parcels of land, the limits of which in all cases shall be confined to the smallest area compatible with the proper care and management of the objects to be protected.

WHEREAS it appears that it would be in the public interest to reserve such lands as a national monument to be known as the Hanford Reach National Monument:

NOW, THEREFORE, I, WILLIAM J. CLINTON, President of the United States of America, by the authority vested in me by section 2 of the Act of June 8, 1906 (34 Stat. 225, 16 U.S.C. 431), do proclaim that there are hereby set apart and reserved as the Hanford Reach National Monument, for the purpose of protecting the objects identified above, all lands and interests in lands owned or controlled by the United States within the boundaries of the area described on the map entitled "Hanford Reach National Monument" attached to and forming a part of this proclamation. The Federal land and interests in land reserved consist of approximately 195,000 acres, which is the smallest area compatible with the proper care and management of the objects to be protected.

All Federal lands and interests in lands within the boundaries of this monument are hereby appropriated and withdrawn from all forms of entry, location, selection, sale, or leasing or other disposition under the public land laws, including but not limited to withdrawal from location, entry, and patent under the mining laws, and from disposition under all laws relating to mineral and geothermal leasing, other than by exchange that furthers the protective purposes of the monument.

For the purpose of protecting the objects identified above, the Secretary of the Interior and the Secretary of Energy shall prohibit all motorized and mechanized vehicle use off road, except for emergency or other federally authorized purposes, including remediation purposes. There is hereby reserved, as of the date of this proclamation and subject to valid existing rights, a quantity of water in the Columbia River sufficient to fulfill the purposes for which this monument is established. Nothing in this reservation shall be construed as a relinquishment or reduction of any water use or rights reserved or appropriated by the United States on or before the date of this proclamation.

For the purpose of protecting the objects identified above, the Secretary of the Interior shall prohibit livestock grazing.

The monument shall be managed by the U.S. Fish and Wildlife Service under existing agreements with the Department of Energy, except that the Department of Energy shall manage the lands within the monument that are not subject to management agreements with the Service, and in developing any management plans and rules and regulations governing the portions of the monument for which the Department of Energy has management responsibility, the Secretary of Energy shall consult with the Secretary of the Interior.

As the Department of Energy and the U.S. Fish and Wildlife Service determine that lands within the monument managed by the Department of Energy become suitable for management by the U.S. Fish and Wildlife Service, the U.S. Fish and Wildlife Service will assume management by agreement with the Department of Energy. All agreements between the U.S. Fish and Wildlife Service and the Department of Energy shall be consistent with the provisions of this proclamation.

Nothing in this proclamation shall affect the responsibility of the Department of Energy under environmental laws, including the remediation of hazardous substances or the restoration of natural resources at the Hanford facility; nor affect the Department of Energy's statutory authority to control public access or statutory responsibility to take other measures for environmental remediation, monitoring, security, safety, or emergency preparedness purposes; nor affect any Department of Energy activities on lands not included within the monument.

Nothing in this proclamation shall be deemed to enlarge or diminish the jurisdiction of the State of Washington with respect to fish and wildlife management.

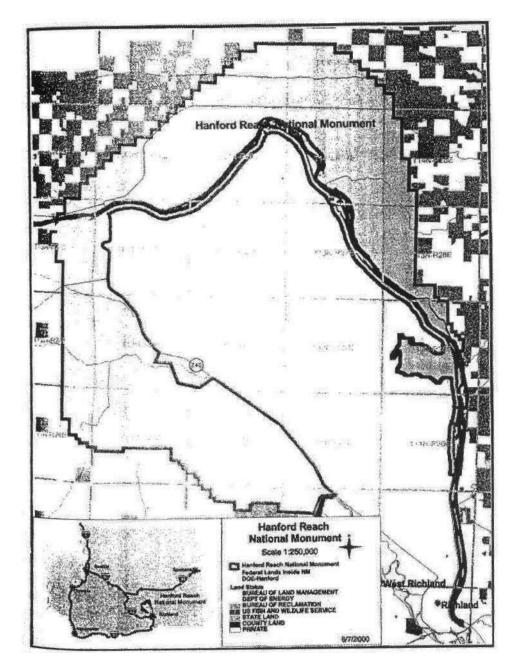
Nothing in this proclamation shall enlarge or diminish the rights of any Indian tribe. The establishment of this monument is subject to valid existing rights.

Nothing in this proclamation shall interfere with the operation and maintenance of existing facilities of the Columbia Basin Reclamation Project, the Federal Columbia River Transmission System, or other existing utility services that are located within the monument. Existing Federal Columbia River Transmission System facilities located within the monument may be replaced, modified and expanded, and new facilities constructed within the monument, as authorized by other applicable law. Such replacement, modification, expansion, or construction of new facilities shall be carried out in a manner consistent with proper care and management of the objects of this proclamation, to be determined in accordance with the management arrangements previously set out in this proclamation.

Nothing in this proclamation shall be deemed to revoke any existing withdrawal, reservation, or appropriation; however, the national monument shall be the dominant reservation.

Warning is hereby given to all unauthorized persons not to appropriate, injure, destroy, or remove any feature of this monument and not to locate or settle upon any of the lands thereof.

IN WITNESS WHEREOF, I have hereunto set my hand this ninth day of June, in the year of our Lord two thousand, and of the Independence of the United States of America the two hundred and twenty-fourth.



14. Ironwood Forest

No. 7320 June 9, 2000, 114 Stat. 3333, 16 U.S.C. 431 note 65 F.R. 37259

ESTABLISHMENT OF THE IRONWOOD FOREST NATIONAL MONUMENT

BY THE PRESIDENT OF THE UNITED STATES OF AMERICA A PROCLAMATION

The landscape of the Ironwood Forest National Monument is swathed with the rich, drought-adapted vegetation of the Sonoran Desert. The monument contains objects of scientific interest throughout its desert environment. Stands of ironwood, palo verde, and saguaro blanket the monument floor beneath the rugged mountain ranges, including the Silver Bell Mountains. Ragged Top Mountain is a biological and geological crown jewel amid the depositional plains in the monument.

The monument presents a quintessential view of the Sonoran Desert with ancient legume and cactus forests. The geologic and topographic variability of the monument contributes to the area's high biological diversity. Ironwoods, which can live in excess of 800 years, generate a chain of influences on associated understory plants, affecting their dispersal, germination, establishment, and rates of growth. Ironwood is the dominant nurse plant in this region, and the Silver Bell Mountains support the highest density of ironwood trees recorded in the Sonoran Desert. Ironwood trees provide, among other things, roosting sites for hawks and owls, forage for desert bighorn sheep, protection for saguaro against freezing, burrows for tortoises, flowers for native bees, dense canopy for nesting of white-winged doves and other birds, and protection against sunburn for night blooming cereus.

The ironwood-bursage habitat in the Silver Bell Mountains is associated with more than 674 species, including 64 mammalian and 57 bird species. Within the Sonoran Desert, Ragged Top Mountain contains the greatest richness of species. The monument is home to species federally listed as threatened or endangered, including the Nichols turk's head cactus and the lesser long-nosed bat, and contains historic and potential habitat for the cactus ferruginous pygmy-owl. The desert bighorn sheep in the monument may be the last viable population indigenous to the Tucson basin.

In addition to the biological and geological resources, the area holds abundant rock art sites and other archeological objects of scientific interest. Humans have inhabited the area for more than 5,000 years. More than 200 sites from the prehistoric Hohokam period (600 A.D. to 1450 A.D.) have been recorded in the area. Two areas within the monument have been listed on the National Register of Historic Places, the Los Robles Archeological District and the Cocoraque Butte Archeological District. The archeological artifacts include rhyolite and brown chert chipped stone, plain and decorated ceramics, and worked shell from the Gulf of California. The area also contains the remnants of the Mission Santa Ana, the last mission constructed in Pimeria Alta.

Section 2 of the Act of June 8, 1906 (34 Stat. 225, 16 U.S.C. 431), authorizes the President, in his discretion, to declare by public proclamation historic landmarks, historic and prehistoric structures, and other objects of historic or scientific interest that are situated upon the lands owned or controlled by the Government of the United States to be national monuments, and to reserve as a part thereof parcels of land, the limits of which

in all cases shall be confined to the smallest area compatible with the proper care and management of the objects to be protected.

WHEREAS it appears that it would be in the public interest to reserve such lands as a national monument to be known as the Ironwood Forest National Monument:

NOW, THEREFORE, I, WILLIAM J. CLINTON, President of the United States of America, by the authority vested in me by section 2 of the Act of June 8, 1906 (34 Stat. 225, 16 U.S.C. 431), do proclaim that there are hereby set apart and reserved as the Ironwood Forest National Monument, for the purpose of protecting the objects identified above, all lands and interests in lands owned or controlled by the United States within the boundaries of the area described on the map entitled "Ironwood Forest National Monument" attached to and forming a part of this proclamation. The Federal land and interests in land reserved consist of approximately 128,917 acres, which is the smallest area compatible with the proper care and management of the objects to be protected.

All Federal lands and interests in lands within the boundaries of this monument are hereby appropriated and withdrawn from all forms of entry, location, selection, sale, or leasing or other disposition under the public land laws, including but not limited to withdrawal from location, entry, and patent under the mining laws, and from disposition under all laws relating to mineral and geothermal leasing, other than by exchange that furthers the protective purposes of the monument.

For the purpose of protecting the objects identified above, the Secretary of the Interior shall prohibit all motorized and mechanized vehicle use off road, except for emergency or authorized administrative purposes.

Lands and interests in lands within the proposed monument not owned by the United States shall be reserved as a part of the monument upon acquisition of title thereto by the United States.

The Secretary of the Interior shall manage the monument through the Bureau of Land Management, pursuant to applicable legal authorities, to implement the purposes of this proclamation.

The Secretary of the Interior shall prepare a transportation plan that addresses the actions, including road closures or travel restrictions, necessary to protect the objects identified in this proclamation.

The establishment of this monument is subject to valid existing rights.

Nothing in this proclamation shall be deemed to enlarge or diminish the jurisdiction of the State of Arizona with respect to fish and wildlife management.

This proclamation does not reserve water as a matter of Federal law. Nothing in this reservation shall be construed as a relinquishment or reduction of any water use or rights reserved or appropriated by the United States on or before the date of this proclamation. The Bureau of Land Management shall work with appropriate State authorities to ensure that any water resources needed for monument purposes are available.

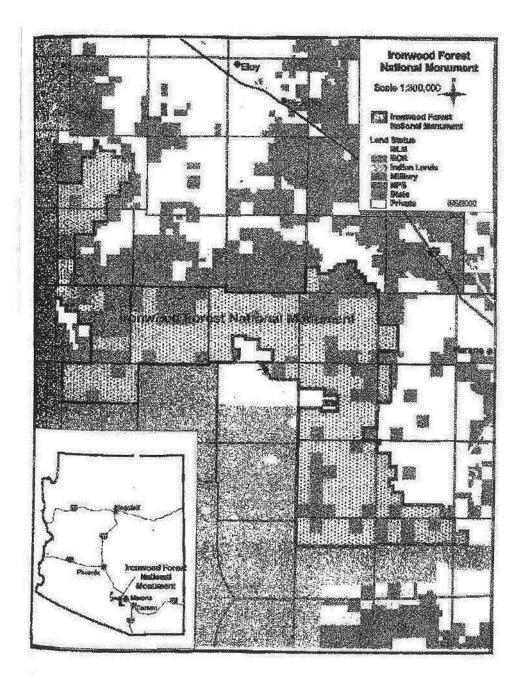
Nothing in this proclamation shall be deemed to enlarge or diminish the rights of any Indian tribe.

Laws, regulations, and policies followed by the Bureau of Land Management in issuing and administering grazing permits or leases on all lands under its jurisdiction shall continue to apply with regard to the lands in the monument.

Nothing in this proclamation shall be deemed to revoke any existing withdrawal, reservation, or appropriation; however, the national monument shall be the dominant reservation.

Warning is hereby given to all unauthorized persons not to appropriate, injure, destroy, or remove any feature of this monument and not to locate or settle upon any of the lands thereof.

IN WITNESS WHEREOF, I have hereunto set my hand this ninth day of June, in the year of our Lord two thousand, and of the Independence of the United States of America the two hundred and twenty-fourth.



15. Kasha-Katuwe Tent Rocks

No. 7394 January 17, 2001, 115 Stat. 2569, 16 U.S.C. 431 note 66 F.R. 7343

ESTABLISHMENT OF THE KASHA-KATUWE TENT ROCKS NATIONAL MONUMENT

BY THE PRESIDENT OF THE UNITED STATES OF AMERICA A PROCLAMATION

Located on the Pajarito Plateau in north central New Mexico, the Kasha-Katuwe Tent Rocks National Monument is a remarkable outdoor laboratory, offering an opportunity to observe, study, and experience the geologic processes that shape natural landscapes, as well as other cultural and biological objects of interest. The area is rich in pumice, ash, and tuff deposits, the light-colored, cone-shaped tent rock formations that are the products of explosive volcanic eruptions that occurred between 6 and 7 million years ago. Small canyons lead inward from cliff faces, and over time, wind and water have scooped openings of all shapes and sizes in the rocks and have contoured the ends of the ravines and canyons into smooth semicircles. In these canyons, erosion-resistant caprocks protect the softer tents below. While the formations are uniform in shape, they vary in height from a few feet to 90 feet, and the layering of volcanic material intersperses bands of grey with beige colored rock.

Amid the formations and in contrast to the muted colors of the rocks of the monument, vibrant green leaves and red bark of manzanita, a shrubby species from the Sierra Madre of Mexico, cling to the cracks and crevices of the cliff faces. Red-tailed hawks, kestrels, violet-green swallows, and Western bluebirds soar above the canyons and use the pinion and ponderosa covered terrain near the cliffs.

The complex landscape and spectacular geologic scenery of the Kasha-Katuwe Tent Rocks National Monument has been a focal point for visitors for centuries. Human settlement is believed to have begun in the monument as a series of campsites during the Archaic period, from approximately 5500 B.C. During the fifteenth century, several large ancestral pueblos were established in the area. Their descendants, the Pueblo de Cochiti, still inhabit the surrounding area. Although the Spanish explorer Don Juan de Onate reached the Pajarito Plateau in 1598, it was not until the late eighteenth century that families began to claim land grants around Tent Rocks from the Spanish Crown. Remnants of human history are scattered throughout the monument.

Section 2 of the Act of June 8, 1906 (34 Stat. 225, 16 U.S.C. 431), authorizes the President, in his discretion, to declare by public proclamation historic landmarks, historic and prehistoric structures, and other objects of historic or scientific interest that are situated upon the lands owned or controlled by the Government of the United States to be national monuments, and to reserve as a part thereof parcels of land, the limits of which in all cases shall be confined to the smallest area compatible with the proper care and management of the objects to be protected.

WHEREAS it appears that it would be in the public interest to reserve such lands as a national monument to be known as the Kasha-Katuwe Tent Rocks National Monument:

NOW, THEREFORE, I, WILLIAM J. CLINTON, President of the United States of America, by the authority vested in me by section 2 of the Act of June 8, 1906 (34 Stat. 225, 16 U.S.C. 431), do proclaim that there are hereby set apart and reserved as the

Kasha-Katuwe Tent Rocks National Monument, for the purpose of protecting the objects identified above, all lands and interests in lands owned or controlled by the United States within the boundaries of the area described on the map entitled "Kasha-Katuwe Tent Rocks National Monument" attached to and forming a part of this proclamation. The Federal land and interests in land reserved consist of approximately 4,148 acres, which is the smallest area compatible with the proper care and management of the objects to be protected.

All Federal lands and interests in lands within the boundaries of this monument are hereby appropriated and withdrawn from all forms of entry, location, selection, sale, or leasing or other disposition under the public land laws, including but not limited to withdrawal from location, entry, and patent under the mining laws, and from disposition under all laws relating to mineral and geothermal leasing, other than by exchange that furthers the protective purposes of the monument.

For the purpose of protecting the objects identified above, the Secretary shall prohibit all motorized and mechanized vehicle use off road, except for emergency or authorized administrative purposes.

Lands and interests in lands within the proposed monument not owned by the United States shall be reserved as a part of the monument upon acquisition of title thereto by the United States.

The Secretary of the Interior shall manage the monument through the Bureau of Land Management, pursuant to applicable legal authorities and in close cooperation with the Pueblo de Cochiti, to implement the purposes of this proclamation.

The Secretary of the Interior shall prepare, within 3 years of this date, a management plan for this monument, and shall promulgate such regulations for its management as he deems appropriate. The management plan shall include appropriate transportation planning that addresses the actions, including road closures or travel restrictions, necessary to protect the objects identified in this proclamation and to further the purposes of the American Indian Religious Freedom Act of August 11, 1978 (42 U.S.C. 1996).

Only a very small amount of livestock grazing occurs inside the monument. The Secretary of the Interior shall retire the portion of the grazing allotments within the monument, pursuant to applicable law, unless the Secretary specifically finds that livestock grazing will advance the purposes of the proclamation.

The establishment of this monument is subject to valid existing rights.


Nothing in this proclamation shall be deemed to enlarge or diminish the jurisdiction of the State of New Mexico with respect to fish and wildlife management.

This proclamation does not reserve water as a matter of Federal law. Nothing in this reservation shall be construed as a relinquishment or reduction of any water use or rights reserved or appropriated by the United States on or before the date of this proclamation. The Secretary shall work with appropriate State authorities to ensure that any water resources needed for monument purposes are available.

Nothing in this proclamation shall be deemed to revoke any existing withdrawal, reservation, or appropriation; however, the national monument shall be the dominant reservation.

Warning is hereby given to all unauthorized persons not to appropriate, injure, destroy, or remove any feature of this monument and not to locate or settle upon any of the lands thereof.

IN WITNESS WHEREOF, I have hereunto set my hand this seventeenth day of January, in the year of our Lord two thousand one, and of the Independence of the United States of America the two hundred and twenty-fifth.



16. Misty Fiords

No. 4623 Dec. 1, 1978, 93 Stat. 1466, 16 U.S.C. 431 note 43 F.R. 57087

MISTY FIORDS NATIONAL MONUMENT

BY THE PRESIDENT OF THE UNITED STATES OF AMERICA A PROCLAMATION

Misty Fiords is an unspoiled coastal ecosystem containing significant scientific and historical features unique in North America. It is an essentially untouched two millionacre area in the Coast Mountains of Southeast Alaska within which are found nearly all of the important geological and ecological characteristics of the region, including, the complete range of coastal to interior climates and ecosystems in a remarkably compact area.

Among the objects of geologic importance are extraordinarily deep and long fiords with sea cliffs rising thousands of feet. Active glaciers along the Canadian border are remnants of the massive ice bodies that covered the region as recently as about 10,000 years ago, at the end of the Pleistocene epoch. However, there have been periodic glacial advances and retreats in more recent historic periods. Some of the area has been free from glaciation for only a short period of time, creating the unusual scientific phenomenon of recent plant succession on newly-exposed land with the accompanying animal species. The Behm Canal, the major inlet at the heart of the area, is more than fifty miles long and extraordinary among natural canals for its length and depth.

The watershed of the Unuk River, which comprises the northern portion of the Misty Fiords area, has its headwaters in Canada. It is steeply mountainous and glaciated and contains the full range of ecosystems and climates from interior to coastal. Mineral springs and lava flows add to the uniqueness of the area and its value for scientific investigation. South of the Unuk, the Chickamin River System and the Le Duc River originate in active glaciers and terminate in Behm Canal. Further south, Rudyerd Bay Fjords and Walker Cove are surrounded by high, cold lakes and mountains extending eastward to Canada.

First inhabitants of Misty Fiords may have settled in the area as long ago as 10,000 years. The area contains cultural sites and objects of historical significance, including traditional native hunting and fishing grounds. Later historical evidence includes a mid-1800's military post-port entry on Tongass Island and a salmon cannery in Behm Canal established in the late 1800's.

Misty Fiords is unique in that the area includes wildlife representative of nearly every ecosystem in southeast Alaska, most notably bald eagles, brown and black bears, moose, wolves, mountain goats and Sitka black-tailed deer. Numerous other bird species nest and feed in the area, notably falcons and waterfowl. Misty Fiords is a major producer of all five species of Pacific salmon and is especially important for king salmon. Numerous other saltwater, freshwater and anadromous fish species and shellfish are plentiful in this area, which is an extraordinarily fertile interface of marine and freshwater environments. Unusual plantlife includes Pacific silver and subalpine fir trees near the northern limit of their range. The area includes an unusual variety of virgin forests, ranging from coastal spruce-hemlock to alpine forests.

As an intact coastal ecosystem, Misty Fiords possesses a collective array of objects of outstanding value for continuing scientific study. The boundaries of the area follow watershed perimeters and include the smallest area compatible with protection of this unique ecosystem and the remarkable geologic and biological objects and features it contains.

Hunting and fishing shall continue to be regulated, permitted and controlled in accord with the statutory authorities applicable to the monument area.

Section 2 of the Act of June 8, 1906 (34 Stat. 225, 16 U.S.C. 431), authorizes the President, at his discretion, to declare by public proclamation historic landmarks historic and prehistoric structures, and other objects of historic or scientific interest that are situated upon the lands owned or controlled by the government of the United States to be National Monuments, and to reserve as part thereof parcels of lands, the limits of which in all cases shall be confined to the smallest area compatible with the proper care and management of the objects to be protected.

NOW, THEREFORE, I, JIMMY CARTER, President of the United States of America, by the authority vested in me by section 2 of the Act of June 8, 1906, (34 Stat. 225, 16 U.S.C. 431), do proclaim that there are hereby set apart and reserved as the Misty Fiords National Monument all lands, including submerged lands, and waters owned or controlled by the United States within the boundaries of the area described on the document entitled "Misty Fiords National Monument (Copper River Meridian)," attached to and forming a part of this Proclamation. The area reserved consists of approximately 2,285,000 acres, and is the smallest area compatible with the proper care and management of the objects to be protected. Lands, including submerged lands, and waters within these boundaries not owned by the United States shall be reserved as a part of the Monument upon acquisition of title thereto by the United States.

All lands, including submerged lands, and all waters within the boundaries of this Monument are hereby appropriated and withdrawn from entry, location, selection, sale or other disposition under the public land laws, other than exchange. There is also reserved all water necessary to the proper care and management of those objects protected by this Monument and for the proper administration of the Monument in accordance with applicable laws.

The establishment of this Monument is subject to valid existing rights, including, but not limited to, valid selection under the Alaska Native Claims Settlement Act, as amended (43 U.S.C. 1601 et seq.), and under or confirmed in the Alaska Statehood Act (48 U.S.C. Note preceding Section 21).

Nothing in this Proclamation shall be deemed to revoke any existing withdrawal, reservation or appropriation, including any withdrawal under section 17(d) (1) of the Alaska Native Claims Settlement Act (43 U.S.C. 1616(d) (1); however, the National Monument shall be the dominant reservation. Nothing in this Proclamation is intended to modify or revoke the terms of the Memorandum of Understanding dated September 1, 1972, entered into between the State of Alaska and the United States as part of the negotiated settlement of Alaska v. Morton, Civil No. A—48—72 (D. Alaska, Complaint filed April 10, 1972).

Warning is hereby given to all unauthorized persons not to appropriate, injure, destroy or remove any feature of this Monument and not to locate or settle upon any of the lands thereof.

IN WITNESS WHEREOF, I have hereunto set my hand this first day of December, in the year of our Lord nineteen hundred and seventy-eight, and of the Independence of the United States of America the two hundred and third.

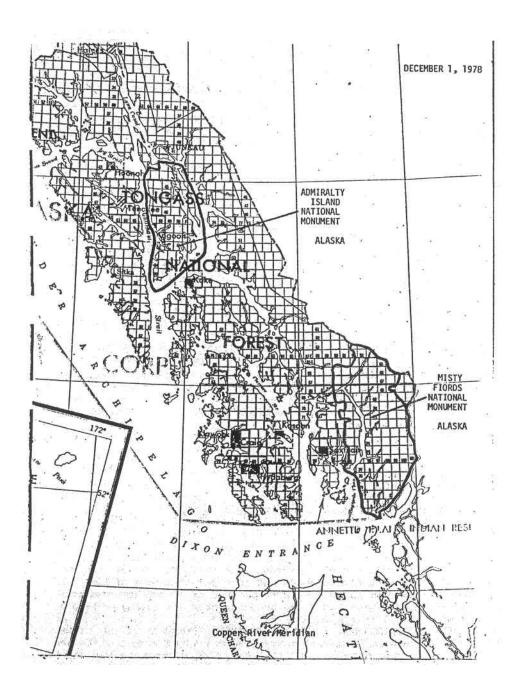
JIMMY CARTER

MISTY FIORDS NATIONAL MONUMENT

COPPER RIVER MERIDIAN

- T. 63 S., R. 92 E., all lands in the Blue Rive drainage
- T. 63 S., Rs. 93 and 94 E.,
- T. 64 S. R. 92 E., all land in the Blue River drainage
- T. 64 S., Rs. 93 through 95 E.,
- T. 65 S., R. 91 E., all land south of the hydrographic divide between East Fork Bradfield River and Grant Creek
- T. 65 S., R. 92 E., all land south of the hydrographic divide between the Unuk River and North Fork Bradfield River
- T. 65 S., R. 93 E., all land south and east of the hydrographic divide
- T. 65 S., Rs. 94 through 97 E.,
- T. 66 S., R. 90 E., all land south and east of the hydrographic divide between Eagle River and Grant Creek
- T. 66 S., R. 91 E., all land in the Grant Creek drainage
- T. 66 S., R. 92 E., all land except the Bradfield River drainage
- T. 66 S. Rs. 93 through 97 E.,
- T. 66 S., R. 98 E., all land west of the hydrographic divide west of the Salmon River drainage
- T. 67 S., R. 91 E., all land east of the hydrographic divide between Burroughs Bay and Eagle River-Bell Arm drainages
- T. 67 S., Rs. 92 through 97 E.,
- T. 67 S., R. 98 E., all land west of the hydrographic divide between Chickamin River and Salmon River drainages
- T. 68 S., R. 91 E., all land east of a line running southwest from a peak on the north township line to the approximate center of Anchor Pass thence southerly through the centerline of Anchor Pass and across Behm Canal and continuing southerly up the ridgeline between Cow Creek and Beaver Creek to the south township
- T. 68 S., Rs. 92 through 96 E.,
- T. 68 S., R. 97 E., all land north and west of hydrographic divide between Salmon River and Chickamin River drainages
- T. 68 S., R. 98 E., all land north and west of hydrographic divide between Salmon River and Chickamin River drainages
- T. 69 S., R. 91 E., all land east of the hydrographic divide between Cow Creek on the east and Beaver Creek-Klu Creek on the west
- T. 69 S., Rs. 92 and 93 E., all land east and north of the hydrographic divide excluding Orchard Creek drainage
- T. 69 S., Rs. 94 through 97 E.,
- T. 69 S., Rs. 98 and 99 E., all land west of the hydrographic divide between Soule River and Davis River drainages
- T. 70 S., R. 92 E., all lands except Orchard Creek drainage
- T. 70 S., R. 93 E. all land east of the hydrographic divide
- T. 70 S., Rs. 94 through 98 E.,
- T. 70 S., R. 99 E. all land south and west of the Seward Mountains ridge and Portland Canal opposite Round Pt. triangulation point
- T. 71 S., R. 92 E., all land east of the hydrographic divide
- T. 71 S., R. 93 E., all land north and east of the hydrographic divide
- T. 71 S., Rs. 94 through 100 E.,
- T. 72 S., R. 93 E., all land east of the hydrographic divide
- T. 72 S., R. 94 through 100 E.

- T. 73 S., R. 93 E., all lands east of the hydrographic divide
- T. 73 S., Rs. 94 through 101 E.,
- T. 74 S., R. 93 E., all land east of the hydrographic divide
- T. 74 S., R. 94 through 101 E.,
- T. 75 S., R. 94 E., all land east of a line running from the northwest corner of the township to a trail between Thorne Arm and Mesa Lake thence east along the trail to southwest tip of Mesa Lake thence southerly along the hydrographic divide to approximately the midpoint of the south township line
- T. 75 S., Rs. 95 through 101 E.,
- T. 76 S. R. 94 E., all land east of the hydrographic divide
- T. 76 S., Rs. 95 through 102 E.,
- T. 77 S., R. 94 E., all land east of the hydrographic divide running southwesterly from Alava Ridge to a point on the shore between triangulation points "Luck" and "Cat"
- T. 77 S., Rs. 95 through 102 E.,
- T. 78 S., Rs. 95 through 101 E.,
- T. 79 S., Rs. 95 through 101 E.,
- T. 80 S., Rs. 96 through 100 E.,
- T. 81 S., Rs. 97 through 100 E.,
- T. 82 S., Rs. 97 through 99 E.



17. Pompeys Pillar

No. 7396

January 17, 2001, 115 Stat. 2576, 16 U.S.C. 431 note 66 F.R. 7351

ESTABLISHMENT OF THE POMPEYS PILLAR NATIONAL MONUMENT

BY THE PRESIDENT OF THE UNITED STATES OF AMERICA A PROCLAMATION

Pompeys Pillar National Monument is a massive sandstone outcrop that rises from an almost two-acre base on the banks of the Yellowstone River 150 feet toward Montana's Big Sky, east of Billings. The monument's premier location at a natural ford in the Yellowstone River, and its geologic distinction as the only major sandstone formation in the area, have made Pompeys Pillar a celebrated landmark and outstanding observation point for more than eleven thousand years of human occupation. Hundreds of markings, petroglyphs, and inscriptions left by visitors have transformed this geologic phenomenon into a living journal of the American West.

The monument's most notable visitor, Captain William Clark of the Lewis and Clark Expedition, arrived at Pompeys Pillar on July 25, 1806, on his return trip from the Pacific coast. Clark's journal recorded his stop at this "remarkable rock" with its "extensive view in every direction." He described an idyllic landscape of grassy plains, snow-capped mountains, and cliffs abutting the wandering river. Clark marked his presence by engraving his name and the date of his visit on the outcrop. This simple inscription is the only remaining physical evidence of Lewis and Clark's epic journey. In his journal, Clark named the rock Pompy's Tower, Pompy being Clark's nickname for Sacagawea's young son, Jean Baptiste Charbonneau, who was born at the expedition's winter camp at Fort Mandan on February 11, 1805. The name was changed to Pompeys Pillar by author Nicholas Biddle when his account of the Expedition was published in 1814.

Ethnographic and archaeological evidence indicates that the Pillar was a place of ritual and religious activity. Hundreds of petroglyphs on the face of the rock, noted by Clark in his journal, reflect the importance of the monument to early peoples. The Crow people, the dominant residents of the region when Clark passed through, call the pillar the "Mountain Lions Lodge" in their language, and it figures prominently in Crow oral history. Pompeys Pillar also includes the markings and signature of a host of characters from the pioneer past, including fur trappers, Yellowstone River steamboat men, frontier army troops, railroad workers, missionaries, and early settlers. In 1873, Lieutenant Colonel George Armstrong Custer and his men camped at its base, where they came under attack from Sioux snipers.

Section 2 of the Act of June 8, 1906 (34 Stat. 225, 16 U.S.C. 431), authorizes the President, in his discretion, to declare by public proclamation historic landmarks, historic and prehistoric structures, and other objects of historic or scientific interest that are situated upon the lands owned or controlled by the Government of the United States to be national monuments, and to reserve as a part thereof parcels of land, the limits of which in all cases shall be confined to the smallest area compatible with the proper care and management of the objects to be protected.

WHEREAS it appears that it would be in the public interest to reserve such lands as a national monument to be known as the Pompeys Pillar National Monument: NOW, THEREFORE, I, WILLIAM J. CLINTON, President of the United States of America, by the authority vested in me by section 2 of the Act of June 8, 1906 (34 Stat. 225, 16 U.S.C. 431), do proclaim that there are hereby set apart and reserved as the Pompeys Pillar National Monument, for the purpose of protecting the objects identified above, all lands and interests in lands owned or controlled by the United States within the boundaries of the area described on the map entitled "Pompeys Pillar National Monument" attached to and forming a part of this proclamation. The Federal land and interests in land reserved consist of approximately 51 acres, which is the smallest area compatible with the proper care and management of the objects to be protected.

All Federal lands and interests in lands within the boundaries of this monument are hereby appropriated and withdrawn from all forms of entry, location, selection, sale, or leasing or other disposition under the public land laws, including but not limited to withdrawal from location, entry, and patent under the mining laws, and from disposition under all laws relating to mineral and geothermal leasing.

Lands and interests in lands within the proposed monument not owned by the United States shall be reserved as a part of the monument upon acquisition of title thereto by the United States.

The Secretary of the Interior shall manage the monument through the Bureau of Land Management, pursuant to applicable legal authorities, to implement the purposes of this proclamation.

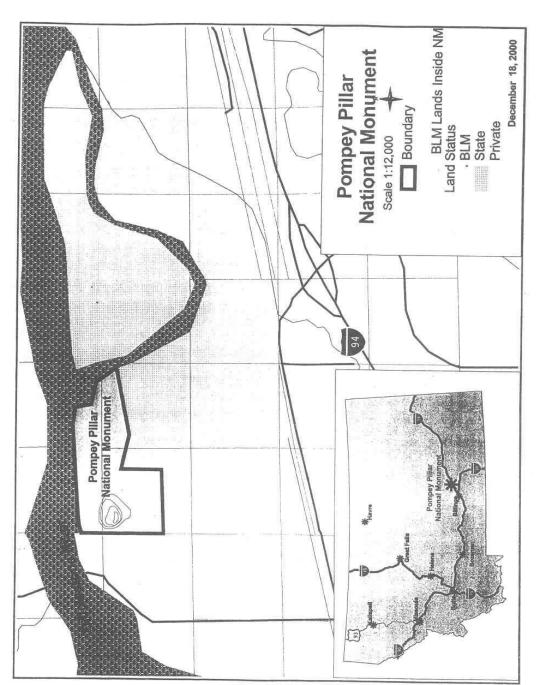
The establishment of this monument is subject to any valid existing rights, including the mineral estate held by the United States in trust for the Crow Tribe.

Nothing in this proclamation shall be deemed to enlarge or diminish the jurisdiction of the State of Montana with respect to fish and wildlife management.

This proclamation does not reserve water as a matter of Federal law. Nothing in this reservation shall be construed as a relinquishment or reduction of any water use or rights reserved or appropriated by the United States on or before the date of this proclamation. The Secretary shall work with appropriate State authorities to ensure that any water resources needed for monument purposes are available.

Nothing in this proclamation shall be deemed to revoke any existing withdrawal, reservation, or appropriation; however, the national monument shall be the dominant reservation. Warning is hereby given to all unauthorized persons not to appropriate, injure, destroy, or remove any feature of this monument and not to locate or settle upon any of the lands thereof.

IN WITNESS WHEREOF, I have hereunto set my hand this seventeenth day of January, in the year of our Lord two thousand one, and of the Independence of the United States of America the two hundred and twenty-fifth.



18. President Lincoln And Soldiers' Home

No. 7329 July 7, 2000, 114 Stat. 3349, 16 U.S.C. 431 note 65 F.R. 43673

PRESIDENT LINCOLN AND SOLDIERS' HOME NATIONAL MONUMENT

BY THE PRESIDENT OF THE UNITED STATES OF AMERICA A PROCLAMATION

Each year from 1862 through 1864, President Abraham Lincoln and his family left the White House to take up residence during the warm weather months at Anderson Cottage, a home in northwest Washington, D.C., on the grounds of a site then known as the Soldiers' Home. It is estimated that President Lincoln spent one quarter of his presidency at this home, riding out to it many evenings from late June until early November. The house and surrounding land are now part of the U.S. Soldiers' and Airmen's Home, a component of the Armed Forces Retirement Home, an independent establishment in the executive branch. This house and its grounds are objects of great historic significance and interest.

It was here, in September of 1862, that President Lincoln completed the drafting of the Emancipation Proclamation. His second floor bedroom and much of the rest of the house are configured as they were when he was in residence, and original mantels, woodwork, and windows are retained. A magnificent copper beech tree under which he read and relaxed is still growing at the site. It was also from this house that, in July of 1864, he traveled 2 miles north to view the battle of Fort Stevens, during which he actually came under fire as he stood beside the Union troops defending the capital. The house has been designated a National Historic Landmark by the National Park Service.

The land was purchased by the Federal Government through the Soldiers' Home Trust Fund in 1851 to establish a home for invalid and disabled soldiers of the U.S. Army, the first such attempt to provide for members of the regular army. The house was first used as a summer retreat by President Buchanan from 1857 to 1860, and continued to be used as such by several presidents, including President Hayes from 1877 to 1880 and President Arthur from 1882 to 1884. It became known as Anderson Cottage in honor of Major Robert Anderson, the Union commanding officer at Fort Sumter at the outbreak of the Civil War.

Section 2 of the Act of June 8, 1906 (34 Stat. 225, 16 U.S.C. 431), authorizes the President, in his discretion, to declare by public proclamation historic landmarks, historic and prehistoric structures, and other objects of historic or scientific interest that are situated upon the lands owned or controlled by the Government of the United States to be national monuments, and to reserve as a part thereof parcels of lands, the limits of which in all cases shall be confined to the smallest area compatible with the proper care and management of the objects to be protected.

WHEREAS it appears that it would be in the public interest to reserve such lands as a national monument to be known as the President Lincoln and Soldiers' Home National Monument:

NOW, THEREFORE, I, William J. Clinton, President of the United States of America, by the authority vested in me by section 2 of the Act of June 8, 1906 (34 Stat. 225, 16 U.S.C. 431), do proclaim that there are hereby set apart and reserved as the

President Lincoln and Soldiers' Home National Monument for the purpose of protecting the objects identified above, all lands and interests in lands owned or controlled by the United States within the boundaries of the area described on the map entitled "President Lincoln and Soldiers' Home National Monument" attached to and forming a part of this proclamation. The Federal land and interests in land reserved consist of approximately 2.3 acres, which is the smallest area compatible with the proper care and management of the objects to be protected.


All Federal lands and interests in lands within the boundaries of this monument are hereby appropriated and withdrawn from all forms of entry, location, selection, sale, or leasing or other disposition under the public land or other Federal laws, including but not limited to withdrawal from location, entry, and patent under the mining laws, and from disposition under all laws relating to mineral and geothermal leasing.

The monument historically has been a part of the U.S. Soldiers' and Airmen's Home, a facility administered by the Armed Forces Retirement Home, an independent establishment of the Executive Branch. The Armed Forces Retirement Home, through the U.S. Soldiers' and Airmen's Home, shall manage the monument as an integral part of that surrounding facility and consistent with the purposes and provisions of this proclamation. In managing the monument, the Armed Forces Retirement Home shall consult with the Secretary of the Interior through the National Park Service.

For the purpose of preserving, restoring, and enhancing the public's appreciation of the monument, the Armed Forces Retirement Home shall prepare, in consultation with the Secretary of the Interior through the National Park Service, a management plan for this monument within 3 years of this date. Further, to the extent authorized, the Armed Forces Retirement Home shall promulgate, in consultation with the Secretary of the Interior through the National Park Service, regulations for the proper care and management of the objects identified above.

Nothing in this proclamation shall be deemed to revoke any existing withdrawal, reservation, or appropriation; however, the national monument shall be the dominant reservation. Warning is hereby given to all unauthorized persons not to appropriate, injure, destroy, or remove any feature of this monument and not to locate or settle upon any of the lands thereof.

IN WITNESS WHEREOF, I have hereunto set my hand this seventh day of July, in the year of our Lord two thousand, and of the Independence of the United States of America the two hundred and twenty-fifth.



19. Sonoran Desert

No. 7397 January 17, 2001, 115 Stat. 2578, 16 U.S.C. 431 note 66 F.R. 7354

ESTABLISHMENT OF THE SONORAN DESERT NATIONAL MONUMENT

BY THE PRESIDENT OF THE UNITED STATES OF AMERICA A PROCLAMATION

The Sonoran Desert National Monument is a magnificent example of untrammeled Sonoran desert landscape. The area encompasses a functioning desert ecosystem with an extraordinary array of biological, scientific, and historic resources. The most biologically diverse of the North American deserts, the monument consists of distinct mountain ranges separated by wide valleys, and includes large saguaro cactus forest communities that provide excellent habitat for a wide range of wildlife species.

The monument's biological resources include a spectacular diversity of plant and animal species. The higher peaks include unique woodland assemblages, while the lower elevation lands offer one of the most structurally complex examples of palo verde/mixed cacti association in the Sonoran Desert. The dense stands of leguminous trees and cacti are dominated by saguaros, palo-verde trees, ironwood, prickly pear, and cholla. Important natural water holes, known as tinajas, exist throughout the monument. The endangered acuna pineapple cactus is also found in the monument.

The most striking aspect of the plant communities within the monument are the abundant saguaro cactus forests. The saguaro is a signature plant of the Sonoran Desert. Individual saguaro plants are indeed magnificent, but a forest of these plants, together with the wide variety of trees, shrubs, and herbaceous plants that make up the forest community, is an impressive site to behold. The saguaro cactus forests within the monument are a national treasure, rivaling those within the Saguaro National Park.

The rich diversity, density, and distribution of plants in the Sand Tank Mountains area of the monument is especially striking and can be attributed to the management regime in place since the area was withdrawn for military purposes in 1941. In particular, while some public access to the area is allowed, no livestock grazing has occurred for nearly 50 years. To extend the extra-ordinary diversity and overall ecological health of the Sand Tanks Mountains area, land adjacent and with biological resources similar to the area withdrawn for military purposes should be subject to a similar management regime to the fullest extent possible.

The monument contains an abundance of packrat middens, allowing for scientific analysis of plant species and climates in past eras. Scientific analysis of the midden shows that the area received far more precipitation 20,000 years ago, and slowly became more arid. Vegetation for the area changed from juniper-oak-pinion pine woodland to the vegetation found today in the Sonoran Desert, although a few plants from the more mesic period, including the Kofa Mountain barberry, Arizona rosewood, and junipers, remain on higher elevations of north-facing slopes.

The lower elevations and flatter areas of the monument contain the creosote-bursage plant community. This plant community thrives in the open expanses between the mountain ranges, and connects the other plant communities together. Rare patches of desert grassland can also be found throughout the monument, especially in the Sand

Tank Mountains area. The washes in the area support a much denser vegetation community than the surrounding desert, including mesquite, ironwood, paloverde, desert honeysuckle, chuperosa, and desert willow, as well as a variety of herbaceous plants. This vegetation offers the dense cover bird species need for successful nesting, foraging, and escape, and birds heavily use the washes during migration.

The diverse plant communities present in the monument support a wide variety of wildlife, including the endangered Sonoran pronghorn, a robust population of desert bighorn sheep, especially in the Maricopa Mountains area, and other mammalian species such as mule deer, javelina, mountain lion, gray fox, and bobcat. Bat species within the monument include the endangered lesser long-nosed bat, the California leaf-nosed bat, and the cave myotis. Over 200 species of birds are found in the monument, including 59 species known to nest in the Vekol Valley area. Numerous species of raptors and owls inhabit the monument, including the elf owl and the western screech owl. The monument also supports a diverse array of reptiles and amphibians, including the Sonoran desert tortoise and the red-backed whiptail. The Bureau of Land Management has designated approximately 25,000 acres of land in the Maricopa Mountains area as critical habitat for the desert tortoise. The Vekol Valley and Sand Tank Mountain areas contain especially diverse and robust populations of amphibians. During summer rainfall events, thousands of Sonoran green toads in the Vekol Valley can be heard moving around and calling out.

The monument also contains many significant archaeological and historic sites, including rock art sites, lithic quarries, and scattered artifacts. Vekol Wash is believed to have been an important prehistoric travel and trade corridor between the Hohokam and tribes located in what is now Mexico. Signs of large villages and permanent habitat sites occur throughout the area, and particularly along the bajadas of the Table Top Mountains. Occupants of these villages were the ancestors of today's O'odham, Quechan, Cocopah, Maricopa, and other tribes. The monument also contains a much used trail corridor 23 miles long in which are found remnants of several important historic trails, including the Juan Bautista de Anza National Historic Trail, the Mormon Battalion Trail, and the Butterfield Overland Stage Route.

Section 2 of the Act of June 8, 1906 (34 Stat. 225, 16 U.S.C. 431), authorizes the President, in his discretion, to declare by public proclamation historic landmarks, historic and prehistoric structures, and other objects of historic or scientific interest that are situated upon the lands owned or controlled by the Government of the United States to be national monuments, and to reserve as a part thereof parcels of land, the limits of which in all cases shall be confined to the smallest area compatible with the proper care and management of the objects to be protected.

WHEREAS, it appears that it would be in the public interest to reserve such lands as a national monument to be known as the Sonoran Desert National Monument.

NOW, THEREFORE, I, WILLIAM J. CLINTON, President of the United States of America, by the authority vested in me by section 2 of the Act of June 8, 1906 (34 Stat. 225, 16 U.S.C. 431), do proclaim that there are hereby set apart and reserved as the Sonoran Desert National Monument, for the purpose of protecting the objects identified above, all lands and interest in lands owned or controlled by the United States within the boundaries of the area described on the map entitled "Sonoran Desert National Monument" attached to and forming a part of this proclamation. The Federal land and interests in land reserved consist of approximately 486,149 acres, which is the smallest area compatible with the proper care and management of the objects to be protected.

For the purpose of protecting the objects identified above, all motorized and mechanized vehicle use off road will be prohibited, except for emergency or authorized administrative purposes.

Nothing in this proclamation shall be deemed to enlarge or diminish the jurisdiction of the State of Arizona with respect to fish and wildlife management.

The establishment of this monument is subject to valid existing rights.

All Federal lands and interests in lands within the boundaries of this monument are hereby appropriated and withdrawn from all forms of entry, location, selection, sale, or leasing or other disposition under the public land laws, including but not limited to withdrawal from location, entry, and patent under the mining laws, and from disposition under all laws relating to mineral and geothermal leasing, other than by exchange that furthers the protective purposes of the monument. Lands and interests in lands within the monument not owned by the United States shall be reserved as a part of the monument upon acquisition of title thereto by the United States.

This proclamation does not reserve water as a matter of Federal law nor relinquish any water rights held by the Federal Government existing on this date. The Federal land management agencies shall work with appropriate State authorities to ensure that water resources needed for monument purposes are available.

The Secretary of the Interior shall manage the monument through the Bureau of Land Management, pursuant to applicable legal authorities, to implement the purposes of this proclamation. That portion identified as Area A on the map, however, shall be managed under the management arrangement established by section 3 of Public Law No. 99-606, 100 Stat. 3460-61, until November 6, 2001, at which time, pursuant to section 5(a) of Public Law No. 99-606, 100 Stat. 3462-63, the military withdrawal terminates. At that time, the Secretary of the Interior shall assume management responsibility for Area A through the Bureau of Land Management. The Secretary of the Interior shall prepare a management plan that addresses the actions, including road closures or travel restrictions, necessary to protect the objects identified in this proclamation.

Laws, regulations, and policies followed by the Bureau of Land Management in issuing and administering grazing permits or leases on all lands under its jurisdiction shall continue to apply with regard to the lands in the monument; provided, however, that grazing permits on Federal lands within the monument south of Interstate Highway 8 shall not be renewed at the end of their current term; and provided further, that grazing on Federal lands north of Interstate 8 shall be allowed to continue only to the extent that the Bureau of Land Management determines that grazing is compatible with the paramount purpose of protecting the objects identified in this proclamation.

Nothing in this proclamation shall be deemed to revoke any existing withdrawal, reservation, or appropriation; however, the national monument shall be the dominant reservation.

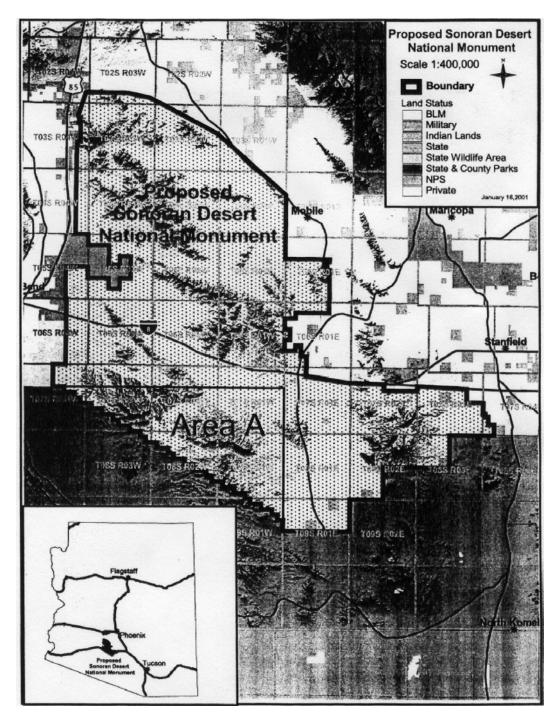
Nothing in this proclamation shall preclude low level overflights of military aircraft, the designation of new units of special use airspace, or the use or establishment of military flight training routes over the lands included in this proclamation.

In order to protect the public during operations at the adjacent Barry M. Goldwater Range, and to continue management practices that have resulted in an exceptionally well preserved natural resource, the current procedures for public access to the portion of the monument depicted as Area A on the attached map shall remain in full force and effect, except to the extent that the United States Air Force agrees to different procedures which the Bureau of Land Management determines are compatible with the protection of the objects identified in this proclamation.

Warning is hereby given to all unauthorized persons not to appropriate, injure, destroy, or remove any feature of this monument and not to locate or settle upon any of the lands thereof.

IN WITNESS WHEREOF, I have hereunto set my hand this seventeenth day of January, in the year of our Lord two thousand one, and of the Independence of the United States of America the two hundred and twenty-fifth.

WILLIAM J. CLINTON



20. Upper Missouri River Breaks

No. 7398 January 17, 2001, 115 Stat. 2583, 16 U.S.C. 431 note 66 F.R. 7359

ESTABLISHMENT OF THE UPPER MISSOURI RIVER BREAKS NATIONAL MONUMENT

BY THE PRESIDENT OF THE UNITED STATES OF AMERICA A PROCLAMATION

The Upper Missouri River Breaks National Monument contains a spectacular array of biological, geological, and historical objects of interest. From Fort Benton upstream into the Charles M. Russell National Wildlife Refuge, the monument spans 149 miles of the Upper Missouri River, the adjacent Breaks country, and portions of Arrow Creek, Antelope Creek, and the Judith River. The area has remained largely unchanged in the nearly 200 years since Meriwether Lewis and William Clark traveled through it on their epic journey. In 1976, the Congress designated the Missouri River segment and corridor in this area a National Wild and Scenic River (Public Law 94-486, 90 Stat. 2327). The monument also encompasses segments of the Lewis and Clark National Historic Trail, the Nez Perce National Historic Trail, and the Cow Creek Island Area of Critical Environmental Concern.

Lewis and Clark first encountered the Breaks country of the monument on their westward leg. In his journal, Clark described the abundant wildlife of the area, including mule deer, elk, and antelope, and on April 29, 1805, the Lewis and Clark expedition recorded the first big horn sheep observation by non-Indians in North America. Lewis' description of the magnificent White Cliffs area on the western side of the monument is especially vivid, and not just for his sometimes colorful spellings:

"The hills and river Clifts which we passed today exhibit a most romantic appearance.... The bluffs of the river rise to height of from 2 to 300 feet and in most places nearly perpendicular; they are formed of remarkable white sandstone which is sufficiently soft to give way readily to the impression of water..."The water in the course of time ... has trickled down the soft sand clifts and worn it into a thousand grotesque figures, which with the help of a little immagination and an oblique view, at a distance are made to represent elegant ranges of lofty freestone buildings, having their parapets well stocked with statuary; collumns of various sculptures both grooved and plain, are also seen supporting long galleries in front of these buildings; in other places on a much nearer approach and with the help of less imagination we see the remains or ruins of elegant buildings; some columns standing and almost entire with their pedestals and capitals; others retaining their pedestals but deprived by time or accident of their capitals, some lying prostrate an broken othe[r]s in the form of vast pyramids of conic structure bearing a serees of other pyramids on their tops. . .

"As we passed on it seemed as if those seens of visionary inchantment would never have and [an] end; for here it is too that nature presents to the view of the traveler vast ranges of walls of tolerable workmanship, so perfect indeed are those walls that I should have thought that nature had attempted here to rival the human art of masonry..."

The monument is covered with sedimentary rocks deposited in shallow seas that covered central and eastern Montana during the Cretaceous period.

Glaciers, volcanic activity, and erosion have since folded, faulted, uplifted, and sculpted the landscape to the majestic form it takes today.

The area remains remote and nearly as undeveloped as it was in 1805. Many of the biological objects described in Lewis' and Clark's journals continue to make the monument their home. The monument boasts the most viable elk herd in Montana and one of the premier big horn sheep herds in the continental United States. It contains essential winter range for sage grouse as well as habitat for prairie dogs. Lewis sent Jefferson a prairie dog specimen which was, as Lewis noted at the time, "new to science." Abundant plant life along the River and across the Breaks country supports this wildlife. The lower reach of the Judith River, just above its confluence with the Missouri, contains one of the few remaining fully functioning cottonwood gallery forest ecosystems on the Northern Plains. Arrow Creek, originally called Slaughter River by Lewis and Clark, contains the largest concentration of antelope and mule deer in the monument as well as important spawning habitat for the endangered pallid sturgeon. An undammed tributary to the Missouri River, Arrow Creek is a critical seed source for cottonwood trees for the flood plain along the Missouri.

The cliff faces in the monument provide perching and nesting habitat for many raptors, including the sparrow hawk, ferruginous hawk, peregrine falcon, prairie falcon, and golden eagle. Several pairs of bald eagles nest along the River in the monument and many others visit during the late fall and early winter. Shoreline areas provide habitat for great blue heron, pelican, and a wide variety of waterfowl. The River and its tributaries in the monument host forty-eight fish species, including goldeye, drum, sauger, walleye, northern pike, channel catfish, and small mouth buffalo. The monument has one of the six remaining paddlefish populations in the United States. The River also supports the blue sucker, shovel nose sturgeon, sicklefin, sturgeon chub, and the endangered pallid sturgeon.

The Bullwacker area of the monument contains some of the wildest country on all the Great Plains, as well as important wildlife habitat. During the stress-inducing winter months, mule deer and elk move up to the area from the river, and antelope and sage grouse move down to the area from the benchlands. The heads of the coulees and breaks also contain archeological and historical sites, from teepee rings and remnants of historic trails to abandoned homesteads and lookout sites used by Meriwether Lewis.

Long before the time of Lewis and Clark, the area was inhabited by numerous native tribes, including the Blackfeet, Assiniboin, Gros Ventre (Atsina), Crow, Plains Cree, and Plains Ojibwa. The confluence of the Judith and Missouri Rivers was the setting for important peace councils in 1846 and 1855. In 1877, the Nez Perce crossed the Missouri and entered the Breaks country in their attempt to escape to Canada. The Cow Island Skirmish occurred in the Breaks and was the last encounter prior to the Nez Perce surrender to the U.S. Army at the Battle of Bear Paw just north of the monument. Pioneers and the Army followed Lewis and Clark in the 1830s establishing Fort Piegan, Fort McKenzie, and Fort Benton. Remnants of this rich history are scattered throughout the monument, and the River corridor retains many of the same qualities and much of the same appearance today as it did then.

Section 2 of the Act of June 8, 1906 (34 Stat. 225, 16 U.S.C. 431), authorizes the President, in his discretion, to declare by public proclamation historic landmarks, historic and prehistoric structures, and other objects of historic or scientific interest that are situated upon the lands owned or controlled by the Government of the United States to be national monuments, and to reserve as a part thereof parcels of land, the limits of which in all cases shall be confined to the smallest area compatible with the proper care and management of the objects to be protected.

WHEREAS it appears that it would be in the public interest to reserve such lands as a national monument to be known as the Upper Missouri River Breaks National Monument:

NOW, THEREFORE, I, WILLIAM J. CLINTON, President of the United States of America, by the authority vested in me by section 2 of the Act of June 8, 1906 (34 Stat. 225, 16 U.S.C. 431), do proclaim that there are hereby set apart and reserved as the Upper Missouri River Breaks National Monument, for the purpose of protecting the objects identified above, all lands and interests in lands owned or controlled by the United States within the boundaries of the area described on the map entitled "Upper Missouri River Breaks National Monument" attached to and forming a part of this proclamation. The Federal land and interests in land reserved consist of approximately 377,346 acres, which is the smallest area compatible with the proper care and management of the objects to be protected.

All Federal lands and interests in lands within the boundaries of this monument are hereby appropriated and withdrawn from all forms of entry, location, selection, sale, or leasing or other disposition under the public land laws, including but not limited to withdrawal from location, entry, and patent under the mining laws, and from disposition under all laws relating to mineral and geothermal leasing, other than by exchange that furthers the protective purposes of the monument. The establishment of this monument is subject to valid existing rights. The Secretary of the Interior shall manage development on existing oil and gas leases within the monument, subject to valid existing rights, so as not to create any new impacts that would interfere with the proper care and management of the objects protected by this proclamation.

The Secretary of the Interior shall prepare a transportation plan that addresses the actions, including road closures or travel restrictions, necessary to protect the objects identified in this proclamation.

For the purpose of protecting the objects identified above, the Secretary shall prohibit all motorized and mechanized vehicle use off road, except for emergency or authorized administrative purposes.

Lands and interests in lands within the proposed monument not owned by the United States shall be reserved as a part of the monument upon acquisition of title thereto by the United States.

The Secretary of the Interior shall manage the monument through the Bureau of Land Management, pursuant to applicable legal authorities, including the National Wild and Scenic Rivers Act, to implement the purposes of this proclamation.

Because waters of the Upper Missouri River through the monument area have already been reserved through the Congress's designation of the area as a component of the National Wild and Scenic River System in 1976, this proclamation makes no additional reservation of water, except in two small tributaries, the Judith River and Arrow Creek. These tributaries contain outstanding objects of biological interest that are dependent on water, such as a fully functioning cottonwood gallery forest ecosystem that is rare in the Northern Plains. Therefore, there is hereby reserved, as of the date of this proclamation and subject to valid existing rights, a quantity of water in the Judith River and Arrow Creek sufficient to fulfill the purposes for which this monument is established. Nothing in this reservation shall be construed as a relinquishment or reduction of any water use or rights reserved or appropriated by the United States on or before the date of this proclamation.

Nothing in this proclamation shall be deemed to enlarge or diminish the jurisdiction of the State of Montana with respect to fish and wildlife management.

Nothing in this proclamation shall be deemed to enlarge or diminish the rights of any Indian tribe.

Laws, regulations, and policies followed by the Bureau of Land Management in issuing and administering grazing permits or leases on all lands under its jurisdiction shall continue to apply with regard to the lands in the monument.

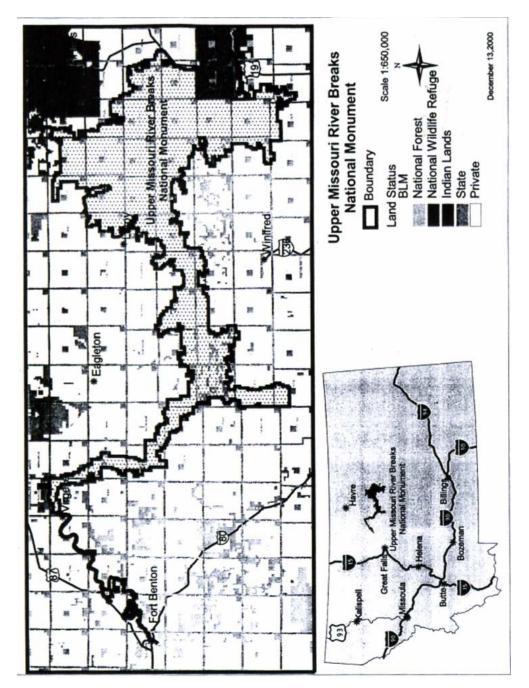
Nothing in this proclamation shall be deemed to revoke any existing withdrawal, reservation, or appropriation; however, the national monument shall be the dominant reservation.

Warning is hereby given to all unauthorized persons not to appropriate, injure, destroy, or remove any feature of this monument and not to locate or settle upon any of the lands thereof.

IN WITNESS WHEREOF, I have hereunto set my hand this seventeenth day of January, in the year of our Lord two thousand one, and of the Independence of the United States of America the two hundred and twenty-fifth.

WILLIAM J. CLINTON





21. Vermilion Cliffs

No. 7374 November 9, 2000, 114 Stat. 3422, 16 U.S.C. 431 note 65 F.R. 69227

VERMILION CLIFFS NATIONAL MONUMENT

BY THE PRESIDENT OF THE UNITED STATES OF AMERICA A PROCLAMATION

Amid the sandstone slickrock, brilliant cliffs, and rolling sandy plateaus of the Vermilion Cliffs National Monument lie outstanding objects of scientific and historic interest. Despite its arid climate and rugged isolation, the monument contains a wide variety of biological objects and has a long and rich human history. Full of natural splendor and a sense of solitude, this area remains remote and unspoiled, qualities that are essential to the protection of the scientific and historic objects it contains.

The monument is a geological treasure. Its centerpiece is the majestic Paria Plateau, a grand terrace lying between two great geologic structures, the East Kaibab and the Echo Cliffs monoclines. The Vermilion Cliffs, which lie along the southern edge of the Paria Plateau, rise 3,000 feet in a spectacular escarpment capped with sandstone underlain by multicolored, actively eroding, dissected layers of shale and sandstone. The stunning Paria River Canyon winds along the east side of the plateau to the Colorado River. Erosion of the sedimentary rocks in this 2,500 foot deep canyon has produced a variety of geologic objects and associated landscape features such as amphitheaters, arches, and massive sandstone walls.

In the northwest portion of the monument lies Coyote Buttes, a geologically spectacular area where crossbeds of the Navajo Sandstone exhibit colorful banding in surreal hues of yellow, orange, pink, and red caused by the precipitation of manganese, iron, and other oxides. Thin veins or fins of calcite cut across the sandstone, adding another dimension to the landscape. Humans have explored and lived on the plateau and surrounding canyons for thousands of years, since the earliest known hunters and gatherers crossed the area 12,000 or more years ago. Some of the earliest rock art in the Southwest can be found in the monument. High densities of Ancestral Puebloan sites can also be found, including remnants of large and small villages, some with intact standing walls, fieldhouses, trails, granaries, burials, and camps.

The monument was a crossroad for many historic expeditions. In 1776, the Dominguez-Escalante expedition of Spanish explorers traversed the monument in search of a safe crossing of the Colorado River. After a first attempt at crossing the Colorado near the mouth of the Paria River failed, the explorers traveled up the Paria Canyon in the monument until finding a steep hillside they could negotiate with horses. This took them out of the Paria Canyon to the east and up into the Ferry Swale area, after which they achieved their goal at the Crossing of the Fathers east of the monument. Antonio Armijo's 1829 Mexican trading expedition followed the Dominguez route on the way from Santa Fe to Los Angeles.

Later, Mormon exploring parties led by Jacob Hamblin crossed south of the Vermilion Cliffs on missionary expeditions to the Hopi villages. Mormon pioneer John D. Lee established Lee's Ferry on the Colorado River just south of the monument in 1871. This paved the way for homesteads in the monument, still visible in remnants of historic ranch structures and associated objects that tell the stories of early settlement. The route taken

by the Mormon explorers along the base of the Paria Plateau would later become known as the Old Arizona Road or Honeymoon Trail. After the temple in St. George, Utah was completed in 1877, the Honeymoon Trail was used by Mormon couples who had already been married by civil authorities in the Arizona settlements, but also made the arduous trip to St. George to have their marriages solemnized in the temple. The settlement of the monument area by Mormon pioneers overlapped with another historic exploration by John Wesley Powell, who passed through the monument during his scientific surveys of 1871.

The monument contains outstanding biological objects that have been preserved by remoteness and limited travel corridors. The monument's vegetation is a unique combination of cold desert flora and warm desert grassland, and includes one threatened species, Welsh's milkweed. This unusual plant, known only in Utah and Arizona, colonizes and stabilizes shifting sand dunes, but is crowded out once other vegetation encroaches.

Despite sporadic rainfall and widely scattered ephemeral water sources, the monument supports a variety of wildlife species. At least twenty species of raptors have been documented in the monument, as well as a variety of reptiles and amphibians. California condors have been reintroduced into the monument in an effort to establish another wild population of this highly endangered species. Desert bighorn sheep, pronghorn antelope, mountain lion, and other mammals roam the canyons and plateaus. The Paria River supports sensitive native fish, including the flannelmouth sucker and the speckled dace.

Section 2 of the Act of June 8, 1906 (34 Stat. 225, 16 U.S.C. 431) authorizes the President, in his discretion, to declare by public proclamation historic landmarks, historic and prehistoric structures, and other objects of historic or scientific interest that are situated upon the lands owned or controlled by the Government of the United States to be national monuments, and to reserve as a part thereof parcels of land, the limits of which in all cases shall be confined to the smallest area compatible with the proper care and management of the objects to be protected.

WHEREAS it appears that it would be in the public interest to reserve such lands as a national monument to be known as the Vermilion Cliffs National Monument:

NOW, THEREFORE, I, William J. Clinton, President of the United States of America, by the authority vested in me by section 2 of the Act of June 8, 1906 (34 Stat. 225, 16 U.S.C. 431), do proclaim that there are hereby set apart and reserved as the Vermilion Cliffs National Monument, for the purpose of protecting the objects identified above, all lands and interests in lands owned or controlled by the United States within the boundaries of the area described on the map entitled "Vermilion Cliffs National Monument" attached to and forming a part of this proclamation. The Federal land and interests in land reserved consist of approximately 293,000 acres, which is the smallest area compatible with the proper care and management of the objects to be protected.

All Federal lands and interests in lands within the boundaries of this monument are hereby appropriated and withdrawn from all forms of entry, location, selection, sale, or leasing or other disposition under the public land laws, including but not limited to withdrawal from location, entry, and patent under the mining laws, and from disposition under all laws relating to mineral and geothermal leasing, other than by exchange that furthers the protective purposes of the monument. For the purpose of protecting the objects identified above, the Secretary shall prohibit all motorized and mechanized vehicle use off road, except for emergency or authorized administrative purposes.

Lands and interests in lands within the proposed monument not owned by the United States shall be reserved as a part of the monument upon acquisition of title thereto by the United States.

The Secretary of the Interior shall manage the monument through the Bureau of Land Management, pursuant to applicable legal authorities, to implement the purposes of this proclamation.

The Secretary of the Interior shall prepare a transportation plan that addresses the actions, including road closures or travel restrictions, necessary to protect the objects identified in this proclamation.

The establishment of this monument is subject to valid existing rights.

Nothing in this proclamation shall be deemed to enlarge or diminish the jurisdiction of the State of Arizona with respect to fish and wildlife management.

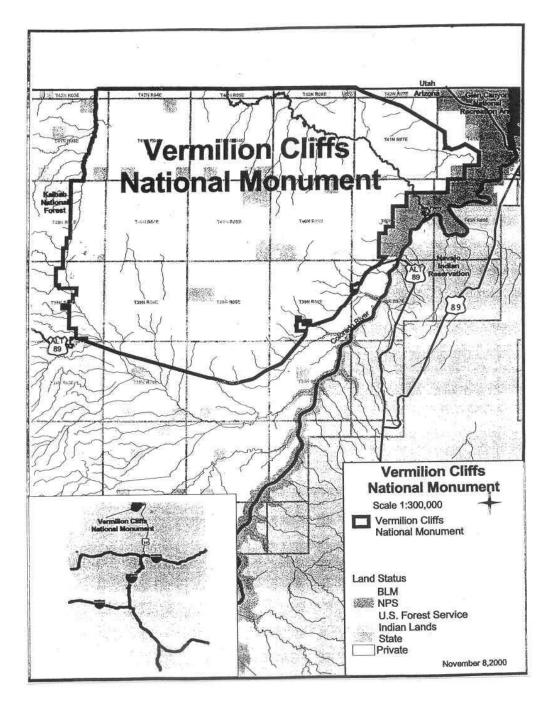
This proclamation does not reserve water as a matter of Federal law. Nothing in this reservation shall be construed as a relinquishment or reduction of any water use or rights reserved or appropriated by the United States on or before the date of this proclamation. The Secretary shall work with appropriate State authorities to ensure that any water resources needed for monument purposes are available.

Laws, regulations, and policies followed by the Bureau of Land Management in issuing and administering grazing permits or leases on all lands under its jurisdiction shall continue to apply with regard to the lands in the monument.

Nothing in this proclamation shall be deemed to revoke any existing withdrawal, reservation, or appropriation; however, the national monument shall be the dominant reservation. Warning is hereby given to all unauthorized persons not to appropriate, injure, destroy, or remove any feature of this monument and not to locate or settle upon any of the lands thereof.

IN WITNESS WHEREOF, I have hereunto set my hand this ninth day of November, in the year of our Lord two thousand, and of the Independence of the United States of America the two hundred and twenty-fifth.

WILLIAM J. CLINTON



22. Yukon Flats

No. 4627 December 1, 1978, 93 Stat. 1473, 16 U.S.C. 431 note 43 F.R. 57119

YUKON FLATS NATIONAL MONUMENT

BY THE PRESIDENT OF THE UNITED STATES OF AMERICA A PROCLAMATION

The Yukon Flats National Monument exemplifies the largest and most complete example on an interior Alaska solar basin with its associated ecosystem. The mountainringed Yukon Flats basin straddles the Arctic Circle and is bisected by the Yukon River.

The physiography of this basin, coupled with the continuous sunlight of the summer months, results in a climatological phenomenon in the basin of warmer summer temperatures and less cloudiness, precipitation and wind than in surrounding areas. These factors produce a lush wetland area, which makes the Yukon Flats basin one of North America's most productive wildlife habitats. The pristine ecological nature of the Yukon Flats offers an excellent opportunity for study of the factors contributing to the immense productivity of the solar basin areas.

The Yukon Flats contributes significant populations of several species of waterfowl to all four of the continent's flyways, including 10-25 percent of the North American breeding population of canvasback ducks. This area is also significant for its capacity to provide nesting for ducks displaced from Canadian pothole provinces in drought years. The productivity, migration flows and key habitat for particular species offer abundant scientific research possibilities.

Additionally, the area produces a unique race of salmon, which migrate over 2,000 miles from the sea to spawn. This genetic capability is unknown elsewhere.

From prehistoric times, the area's rich populations of furbearers have attracted humans to the area. The establishment of Fort Yukon, the first English speaking settlement in Alaska, was directly related to the Hudson Bay Company's fur trade. The area's preservation offers to the scientist the opportunity to investigate the life and society of the peoples, which utilized these resources.

The land withdrawn and reserved by this Proclamation for the protection of the geological, historical, biological and other phenomena enumerated above supports now, as it has in the past, the unique subsistence culture of the local residents. The continued existence of this culture, which depends on subsistence hunting, and its availability for study, enhance the historic and scientific values of the natural objects protected herein because of the ongoing interaction of the subsistence culture with those objects. Accordingly, the opportunity for the local residents to engage in subsistence hunting is a value to be protected and will continue under the administration of the monument.

Section 2 of the Act of June 8, 1906 (34 Stat. 225, 16 U.S.C. 431), authorizes the President, in his discretion, to declare by public proclamation historic landmarks, historic and prehistoric structures, and other objects of historic or scientific interest that are situated upon the lands owned or controlled by the Government of the United States to be national monuments, and to reserve as part thereof parcels of land, the limits of which in all cases shall be confined to the smallest area compatible with the proper care and management of the objects to be protected.

NOW, THEREFORE, I, JIMMY CARTER, President of the United States of America, by the authority vested in me by Section 2 of the Act of June 8, 1906, (34 Stat. 225, 16 U.S.C. 431), do proclaim that there are hereby set apart and reserved as the Yukon Flats National Monument all lands, including submerged lands, and waters owned or controlled by the United States within the boundaries of the area depicted as the Yukon Flats National Monument on the map numbered FWS-81-00-1514 attached to and forming a part of this Proclamation. The area reserved consists of approximately 10,600,000 acres, and is the smallest area compatible with the proper care and management of the objects to be protected. Lands, including submerged lands, and waters within these boundaries not owned by the United States shall be reserved as a part of the monument upon acquisition of title thereto by the United States.

All lands, including submerged lands, and all waters within the boundaries of this monument, are hereby appropriated and withdrawn from entry, location, selection, sale or other disposition under the public land laws, other than exchange. There is also reserved all water necessary to the proper care and management of those objects protected by this monument and for the proper administration of the monument in accordance with applicable laws.

The establishment of this monument is subject to valid existing rights, including, but not limited to, valid selections under the Alaska Native Claims Settlement Act, as amended (43 U.S.C. 1601 et seq.), and under or confirmed in the Alaska Statehood Act (48 U.S.C. Note preceding Section 21).

Nothing in this Proclamation shall be deemed to revoke any existing withdrawal, reservation or appropriation, including any withdrawal under section 17(d)(1) of the Alaska Native Claims Settlement Act (43 U.S.C. 1616(d)(1)); however, the national monument shall be the dominant reservation. Nothing in this Proclamation is intended to modify or revoke the terms of the Memorandum of Understanding dated September 1, 1972, entered into between the State of Alaska and the United States as part of the negotiated settlement of Alaska v. Morton, Civil No. A-48-72 (D. Alaska, Complaint filed April 10, 1972).

The Secretary of the Interior shall promulgate such regulations as are appropriate, including regulation of sport hunting, and of the opportunity to engage in a subsistence lifestyle by local residents. The Secretary may close this national monument, or any portion thereof, to subsistence uses of a particular fish, wildlife or plant population if necessary for reasons of public safety, administration, or to ensure the natural stability or continued viability of such population.

Warning is hereby given to all unauthorized persons not to appropriate, injure, destroy or remove any feature of this monument and not to locate or settle upon any of the lands thereof.

IN WITNESS WHEREOF, I have hereunto set my hand this 1st day of December, in the year of our Lord nineteen hundred and seventy-eight, and of the Independence of the United States of America the two hundred and third.

JIMMY CARTER

Note: The maps which formed a part of this proclamation are not reproduced here since the reduction necessary from the original would render them unreadable.